

**AGENDA ITEM NO. 2** 

# **LOCAL REVIEW BODY**

**2 OCTOBER 2019** 

# **CONTINUED PLANNING APPLICATION FOR REVIEW**

RESUME CONSIDERATION OF A REQUEST FOR REVIEW OF REFUSAL OF PLANNING PERMISSION WHICH THE LOCAL REVIEW BODY AT THE MEETING HELD ON 7 AUGUST 2019 DECIDED TO CONTINUE FOR VIEWS ON HISTORIC ENVIRONMENT SCOTLAND'S HISTORIC ENVIRONMENT POLICY FOR SCOTLAND (HEPS) PUBLISHED IN MAY 2019 AS IT IMPACTS UPON THE APPLICATION TO THE LOCAL REVIEW BODY

**MR J SWEENEY** 

ALTERATIONS, EXTENSION AND CONVERSION OF STABLES TO FORM NEW DWELLING:

6 ROSENEATH STREET, GREENOCK (19/0010/IC)

Contents (please refer to agenda for 7 August meeting for items 1 – 11)

- 1. Planning Application dated 21 January 2019 together with Plans
- 2. Appointed Officer's Site Photographs
- 3. Appointed Officer's Report of Handling dated 22 March 2019

To view Adopted Inverclyde Local Development Plan 2014 see: <a href="https://www.inverclyde.gov.uk/planning-and-the-environment/planning-policy/development-planning/ldp">https://www.inverclyde.gov.uk/planning-and-the-environment/planning-policy/development-planning/ldp</a>

To view Proposed Inverclyde Local Development Plan see: <a href="https://www.inverclyde.gov.uk/planning-and-the-environment/planning-policy/development-planning/new-ldp">https://www.inverclyde.gov.uk/planning-and-the-environment/planning-policy/development-planning/new-ldp</a>

To view Historic Environment Policy for Scotland (which supersedes Historic Scotland's SHEP) see:

https://www.historicenvironment.scot/advice-and-support/planning-and-quidance/historic-environment-policy-for-scotland-heps/

To view Historic Environment Scotland's "Managing Change in the Historic Environment" guidance note on 'Setting' see <a href="https://www.historicenvironment.scot/archives-and-research/publications/publication/?publicationId=80b7c0a0-584b-4625-b1fd-a60b009c2549">https://www.historicenvironment.scot/archives-and-research/publications/publication/?publicationId=80b7c0a0-584b-4625-b1fd-a60b009c2549</a>

- 4. Adopted Planning Application Advice Notes 2 and 3 Single Plot Residential Development and Private and Public Open Space Provision in New Residential Development
- 5. Proposed Planning Application Advice Notes 2 and 3 Single Plot Residential Development and Private and Public Open Space Provision in New Residential Development

- 6. Planning Application and Plan, Appointed Officer's Report of Handling and Decision Notice issued by Head of Regeneration and Planning in relation to planning application 15/0024/IC for change of use and alterations to former coach house to form dwelling at 45 Esplanade, Greenock
- 7. Consultation responses in relation to Planning Application
- 8. Representation in relation to Planning Application
- 9. Decision Notice dated 22 March 2019 issued by Head of Regeneration & Planning
- 10. Notice of Review Form dated 20 June 2019 with supporting documentation from Nicholson McShane Architects
- 11. Suggested advisory notes should planning permission be granted on review
- 12. Corrections to Appointed Officer's Report of Handling Content
- 13. Planning Application and Plans, Appointed Officer's Report of Handling and Decision Notice issued by Head of Regeneration and Planning in relation to planning application 16/0102/IC for conversion of stables to a two bedroom, one and a half storey house at 6 Roseneath Street, Greenock
- 14 Email dated 20 August 2019 on behalf of Appointed Officer

1. PLANNING APPLICATION DATED 21 JANUARY 2019 TOGETHER WITH PLANS



Municipal Buildings Clyde Square Greenock PA15 1LY Tel: 01475 717171 Fax: 01475 712 468 Email: devcont.planning@inverclyde.gov.uk Applications cannot be validated until all the necessary documentation has been submitted and the required fee has been paid. Thank you for completing this application form: ONLINE REFERENCE 100150995-001 The online reference is the unique reference for your online form only. The Planning Authority will allocate an Application Number when your form is validated. Please quote this reference if you need to contact the planning Authority about this application. Type of Application What is this application for? Please select one of the following: \* Application for planning permission (including changes of use and surface mineral working). Application for planning permission in principle. Further application, (including renewal of planning permission, modification, variation or removal of a planning condition etc) Application for Approval of Matters specified in conditions. **Description of Proposal** Please describe the proposal including any change of use: \* (Max 500 characters) Conversion of Former Stables into Dwelling ☐ Yes ☒ No Is this a temporary permission? \* ☐ Yes ☒ No If a change of use is to be included in the proposal has it already taken place? (Answer 'No' if there is no change of use.) \* Has the work already been started and/or completed? \* No □ Yes – Started □ Yes - Completed **Applicant or Agent Details** Are you an applicant or an agent? \* (An agent is an architect, consultant or someone else acting ☐ Applicant ☒ Agent on behalf of the applicant in connection with this application)

Agent Details								
Please enter Agent details								
Company/Organisation:	Nicholson McShane Architects							
Ref. Number:		You must enter a Bu	uilding Name or Number, or both: *					
First Name: *	Paul	Building Name:	Ladyburn Business Centre					
Last Name: *	McShane	Building Number:	10					
Telephone Number: *	01475325025	Address 1 (Street): *	Pottery Street					
Extension Number:		Address 2:						
Mobile Number:		Town/City: *	Greenock					
Fax Number:		Country: *	Scotland					
		Postcode: *	PA15 2UH					
Email Address: *	consents@nicholsonmcshane.co.uk							
☑ Individual ☐ Orga								
Applicant Det								
Please enter Applicant de		I						
Title:	Mr	You must enter a Bu	uilding Name or Number, or both: *					
Other Title:		Building Name:						
First Name: *	Jim	Building Number:	6					
Last Name: *	Sweeney	Address 1 (Street): *	Roseneath Street					
Company/Organisation		Address 2:						
Telephone Number: *		Town/City: *	Greenock					
Extension Number:		Country: *	Scotland					
Mobile Number:		Postcode: *	PA16 7RZ					
Fax Number:								
Email Address: *								

Site Address I	Details						
Planning Authority:	Inverclyde Council						
Full postal address of the s	site (including postcode v	where available):					
Address 1:	6 ROSENEATH STR	EET					
Address 2:							
Address 3:							
Address 4:							
Address 5:							
Town/City/Settlement:	GREENOCK						
Post Code:	PA16 7RZ						
Please identify/describe th	e location of the site or s	ites					
Northing 6	77807		Easting	226274			
Pre-Applicatio	n Discussion	1					
Have you discussed your p					☐ Yes ☒ No		
Site Area							
Please state the site area:		309.60					
Please state the measurer	ment type used:	Hectares (ha)	Square Metre	s (sq.m)			
Existing Use							
Please describe the currer	nt or most recent use: * (	Max 500 characte	ers)				
Outbuildings							
Access and Parking							
Are you proposing a new a lf Yes please describe and you propose to make. You	altered vehicle access to	the position of an	y existing. Altered o	r new access points, hig	Yes X No		

Are you proposing any change to public paths, public rights of way or affecting any public right of acces	s? * Yes X No
If Yes please show on your drawings the position of any affected areas highlighting the changes you pro arrangements for continuing or alternative public access.	opose to make, including
How many vehicle parking spaces (garaging and open parking) currently exist on the application Site?	0
How many vehicle parking spaces (garaging and open parking) do you propose on the site (i.e. the Total of existing and any new spaces or a reduced number of spaces)? *	2
Please show on your drawings the position of existing and proposed parking spaces and identify if these types of vehicles (e.g. parking for disabled people, coaches, HGV vehicles, cycles spaces).	e are for the use of particular
Water Supply and Drainage Arrangements	
Will your proposal require new or altered water supply or drainage arrangements? *	Ⅺ Yes ☐ No
Are you proposing to connect to the public drainage network (eg. to an existing sewer)? *	
Yes – connecting to public drainage network	
No – proposing to make private drainage arrangements     ∇	
Not Applicable – only arrangements for water supply required	
Do your proposals make provision for sustainable drainage of surface water?? * (e.g. SUDS arrangements) *	☐ Yes ☒ No
Note:-	
Please include details of SUDS arrangements on your plans	
Selecting 'No' to the above question means that you could be in breach of Environmental legislation.	
Are you proposing to connect to the public water supply network? *	
¥ Yes	
No, using a private water supply	
No connection required	(
If No, using a private water supply, please show on plans the supply and all works needed to provide it	(on or oπ site).
Assessment of Flood Risk	
Is the site within an area of known risk of flooding? *	Yes No Don't Know
If the site is within an area of known risk of flooding you may need to submit a Flood Risk Assessment to determined. You may wish to contact your Planning Authority or SEPA for advice on what information in	
Do you think your proposal may increase the flood risk elsewhere? *	Yes No Don't Know
Trees	
Are there any trees on or adjacent to the application site? *	☐ Yes ☒ No
If Yes, please mark on your drawings any trees, known protected trees and their canopy spread close to any are to be cut back or felled.	o the proposal site and indicate if
Waste Storage and Collection	
Do the plans incorporate areas to store and aid the collection of waste (including recycling)? *	⊠ Yes □ No

If Yes or No, please provide further details: * (Max 500 characters)							
Refuse Storage will be accommodated within the curtilage of the site							
Residential Units Including Conversion							
Does your proposal include new or additional houses and/or flats? *	X Yes □ No						
How many units do you propose in total? *							
Please provide full details of the number and types of units on the plans. Additional information may be provide statement.	ed in a supporting						
All Types of Non Housing Development – Proposed New Fl	oorspace						
Does your proposal alter or create non-residential floorspace? *	☐ Yes ☒ No						
Schedule 3 Development							
Does the proposal involve a form of development listed in Schedule 3 of the Town and Country Planning (Development Management Procedure (Scotland) Regulations 2013 *	X No ☐ Don't Know						
If yes, your proposal will additionally have to be advertised in a newspaper circulating in the area of the develop authority will do this on your behalf but will charge you a fee. Please check the planning authority's website for fee and add this to your planning fee.							
If you are unsure whether your proposal involves a form of development listed in Schedule 3, please check the notes before contacting your planning authority.	Help Text and Guidance						
Planning Service Employee/Elected Member Interest							
Is the applicant, or the applicant's spouse/partner, either a member of staff within the planning service or an elected member of the planning authority? *	☐ Yes ☒ No						
Certificates and Notices							
CERTIFICATE AND NOTICE UNDER REGULATION 15 – TOWN AND COUNTRY PLANNING (DEVELOPME PROCEDURE) (SCOTLAND) REGULATION 2013	ENT MANAGEMENT						
One Certificate must be completed and submitted along with the application form. This is most usually Certificate B, Certificate C or Certificate E.	ate A, Form 1,						
Are you/the applicant the sole owner of ALL the land? *	X Yes ☐ No						
Is any of the land part of an agricultural holding? *	☐ Yes ☒ No						
Certificate Required							
The following Land Ownership Certificate is required to complete this section of the proposal:							
Certificate A							

Land Ov	vnership Certificate							
Certificate and Notic Regulations 2013	ce under Regulation 15 of the Town and Country Planning (Development Management Procedure) (Scotland)							
Certificate A								
I hereby certify that	_							
lessee under a leas	(1) - No person other than myself/the applicant was an owner (Any person who, in respect of any part of the land, is the owner or is the lessee under a lease thereof of which not less than 7 years remain unexpired.) of any part of the land to which the application relates at the beginning of the period of 21 days ending with the date of the accompanying application.							
(2) - None of the lar	nd to which the application relates constitutes or forms part of an agricultural holding							
Signed:	Paul McShane							
On behalf of:	Mr Jim Sweeney							
Date:	21/01/2019							
	☑ Please tick here to certify this Certificate. *							
Checklist -	- Application for Planning Permission							
Town and Country I	Planning (Scotland) Act 1997							
The Town and Cour	ntry Planning (Development Management Procedure) (Scotland) Regulations 2013							
in support of your a	noments to complete the following checklist in order to ensure that you have provided all the necessary information pplication. Failure to submit sufficient information with your application may result in your application being deemed g authority will not start processing your application until it is valid.							
that effect? *	application where there is a variation of conditions attached to a previous consent, have you provided a statement to  Not applicable to this application							
	eation for planning permission or planning permission in principal where there is a crown interest in the land, have							
you provided a state	ement to that effect? *  Not applicable to this application							
development belong you provided a Pre-	eation for planning permission, planning permission in principle or a further application and the application is for ging to the categories of national or major development (other than one under Section 42 of the planning Act), have Application Consultation Report? *  Not applicable to this application							
Town and Country I	Planning (Scotland) Act 1997							
The Town and Cou	ntry Planning (Development Management Procedure) (Scotland) Regulations 2013							
major developments Management Proce	cation for planning permission and the application relates to development belonging to the categories of national or is and you do not benefit from exemption under Regulation 13 of The Town and Country Planning (Development adure) (Scotland) Regulations 2013, have you provided a Design and Access Statement? *  Not applicable to this application							
to regulation 13. (2) Statement? *	cation for planning permission and relates to development belonging to the category of local developments (subject and (3) of the Development Management Procedure (Scotland) Regulations 2013) have you provided a Design  Not applicable to this application							
	relates to installation of an antenna to be employed in an electronic communication network, have you provided an							

Yes No No applicable to this application

	planning permission, planning permission in principle, an application for appro or mineral development, have you provided any other plans or drawings as ne	
Site Layout Plan or Bloc	k plan	
Elevations.	γ μαιι.	
Floor plans.		
Cross sections.		
X Roof plan.		
Master Plan/Framework	Plan.	
Landscape plan.		
Photographs and/or pho	tomontages.	
Other.		
If Other, please specify: * (M	ax 500 characters)	
Provide copies of the following	g documents if applicable:	
A copy of an Environmental S	Statement *	Yes X N/A
• •		Yes X N/A
A Design Statement or Design A Flood Risk Assessment. *	n and Access Statement.	Yes X N/A
	ent (including proposals for Sustainable Drainage Systems). *	Yes N/A
Drainage/SUDS layout. *	and (including proposals for Sustainable Drainage Systems).	Yes N/A
A Transport Assessment or T	ravel Plan	Yes N/A
Contaminated Land Assessm		☐ Yes ☒ N/A
Habitat Survey. *		Yes N/A
A Processing Agreement. *		Yes N/A
	'C) 44 500 L	00
Other Statements (please spe	ecity). (Max 500 characters)	
Doctoro For A	nnlication to Planning Authority	
Deciale - For A	pplication to Planning Authority	
	hat this is an application to the planning authority as described in this form. That information are provided as a part of this application.	ne accompanying
Declaration Name:	Mr Douglas Nicholson	
Declaration Date:	21/01/2019	
Payment Details	<del></del>	
Cheque: Mr Paul McShane	000100	Created: 21/01/2019 16:12
		Greateu. 2 1/0 1/2019 10.12



DATE

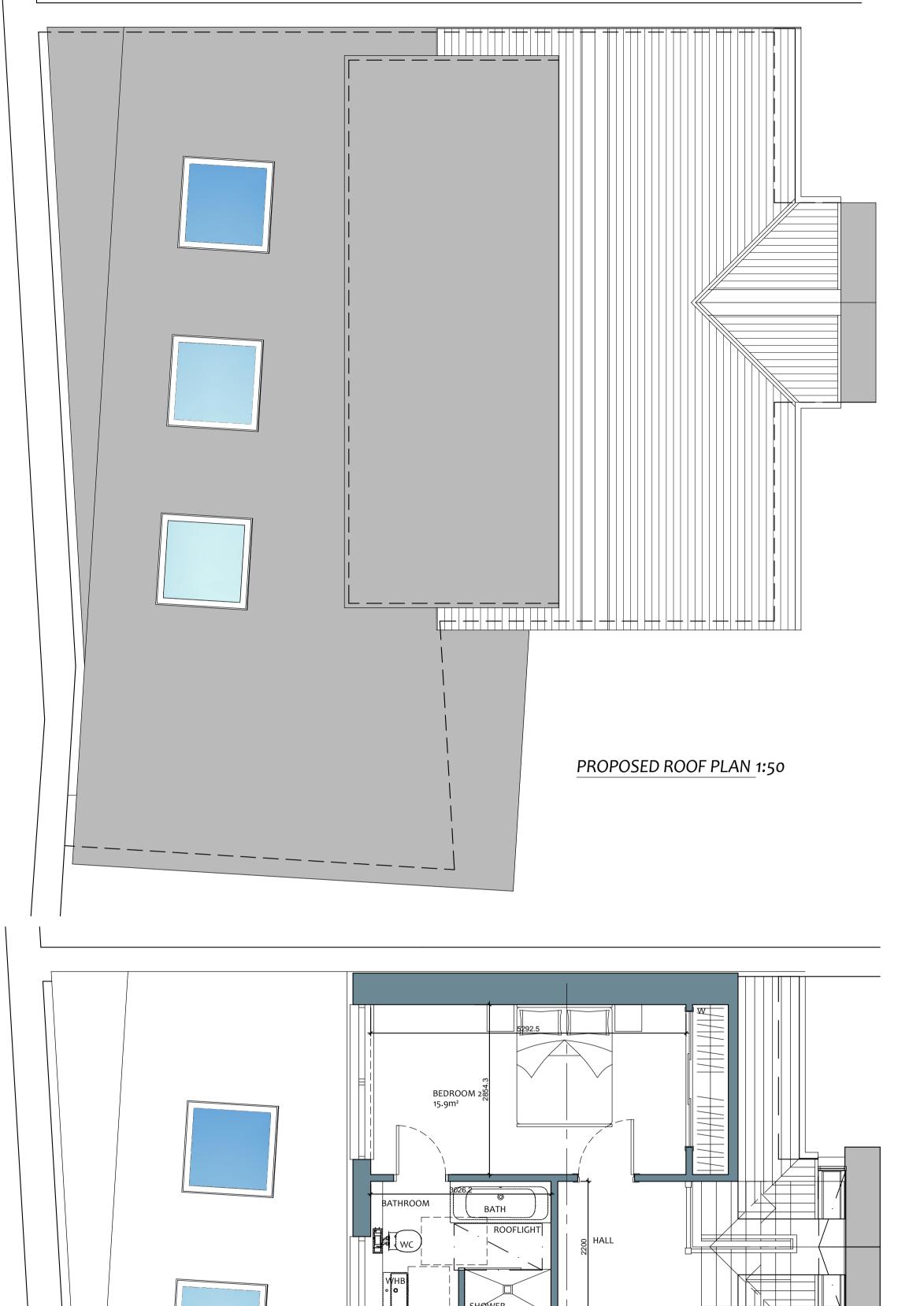
PAPER SIZE

REVISION

CHECKED BY

A1







REVISION

DESCRIPTION

Revised as per Client meeting.

15/08/18

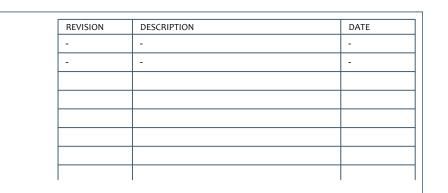




PROPOSED FIRST FLOOR PLAN

1:50



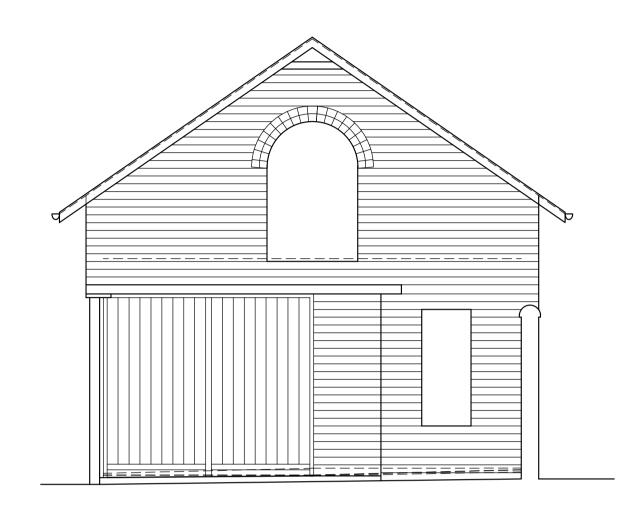


nicholson mcshane architects

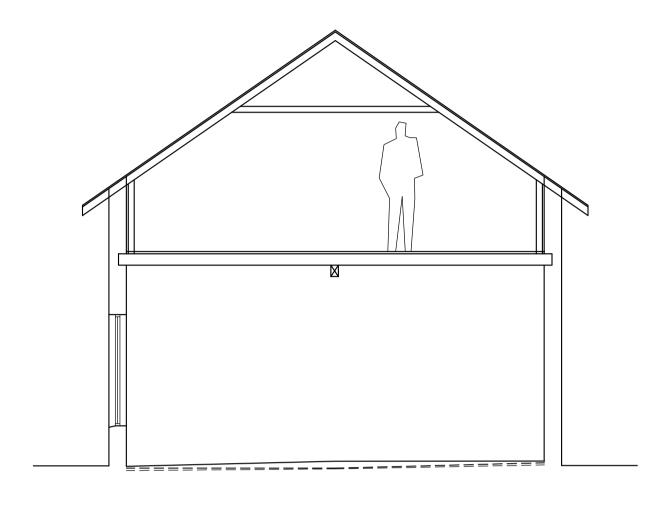
UNIT 10, LADYBURN BUSINESS PARK, POTTERY STREET, GREENOCK, PA15 2UH

NICHOLSON McSHANE ARCHITECTS IS THE TRADING NAME OF NICHOLSON McSHANE CHARTERED ARCHITECTS LTD. COPYRIGHT RESERVED


e info@nicholsonmcshane.co.uk t 01475 325025 w nicholsonmcshane.co.uk



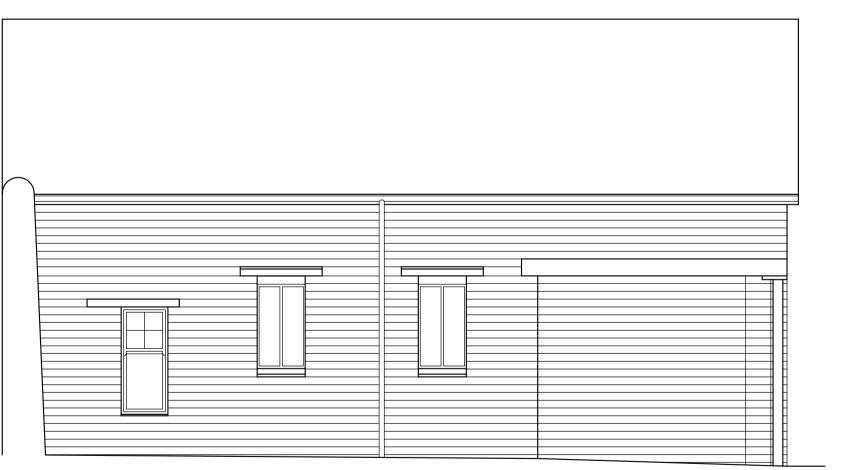
EXISTING EAST ELEVATION 1:50



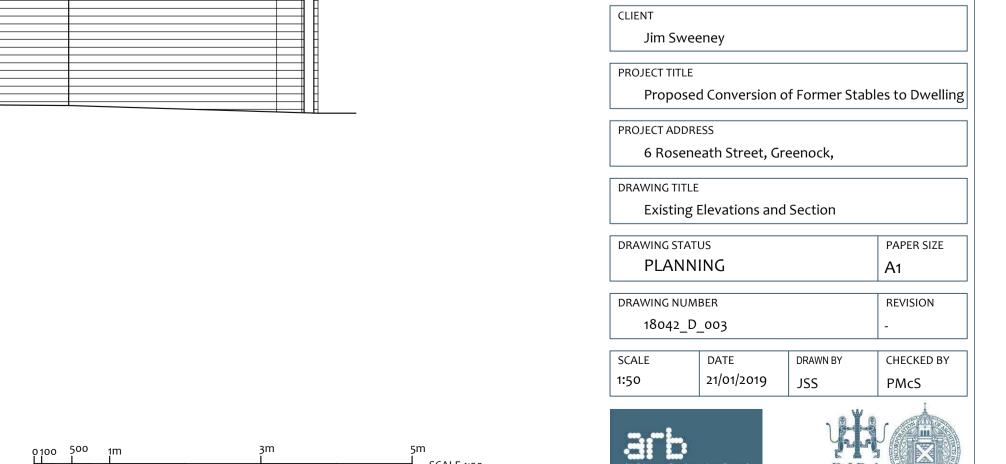
EXISTING EAST SECTION 1:50



EXISTING NORTH ELEVATION 1:50



EXISTING SOUTH ELEVATION 1:50







Model South Elevation looking onto Boundary Wall



Model East Aerial View Towards Entrance





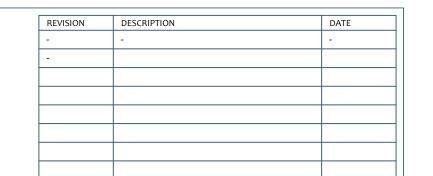
Model View Looking Towards Road



Model North Aerial View



Model South Aerial View





UNIT 10, LADYBURN BUSINESS PARK, POTTERY STREET, GREENOCK, PA15 2UH

e info@nicholsonmcshane.co.uk t 01475 325025 w nicholsonmcshane.co.uk

CLIENT

Mr Sweeney

PROJECT TITLE

Proposed Conversion of Former Stables to Dwelling

PROJECT ADDRESS 6 Roseneath Street, Greenock, PA16 7RZ

DRAWING TITLE

Model Views

DRAWING STATUS

PLANNING

DRAWING NUMBER REVISION

18042\_D\_005

DRAWN BY CHECKED BY 08/01/19

PMcS



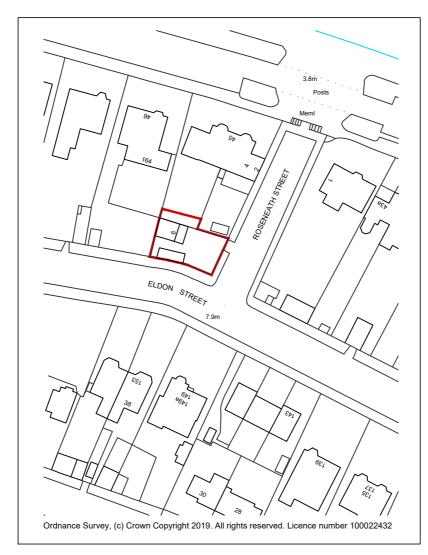


PAPER SIZE

NICHOLSON McSHANE ARCHITECTS IS THE TRADING NAME OF NICHOLSON McSHANE CHARTERED ARCHITECTS LTD. COPYRIGHT RESERVED



REVISION	DESCRIPTION	DATE
-	-	-
-		





Site Application Boundary

o 5n		25m		100m
1m	10m	5	om	

CLIENT Mr J Sweeney				PROJECT TITLE Proposed Alterations & New Dwelling				
PROJECT ADDRESS  No. 6 Roseneath Street, Greenock, PA16 7RZ			DRAWING TITLE Location Plan					
DRAWING STATUS PLANNING	PAPER SIZE  A4	DRAWING NUMBER 18042_LP	REVISION -	SCALE 1:1250	DATE 04/01/19	DRAWN BY PMcS	CHCK'D BY -	



nicholson mcshane architects UNIT 10, LADYBURN BUSINESS PARK, POTTERY STREET, GREENOCK, PA15 2UH

- e info@nicholsonmcshane.co.uk
- t 01475 325025
- w nicholsonmcshane.co.uk





NICHOLSON McSHANE ARCHITECTS IS THE TRADING NAME OF NICHOLSON McSHANE CHARTERED ARCHITECTS LTD. COPYRIGHT RESERVED

2. APPOINTED OFFICER'S SITE PHOTOGRAPHS (taken on 23 May 2019)



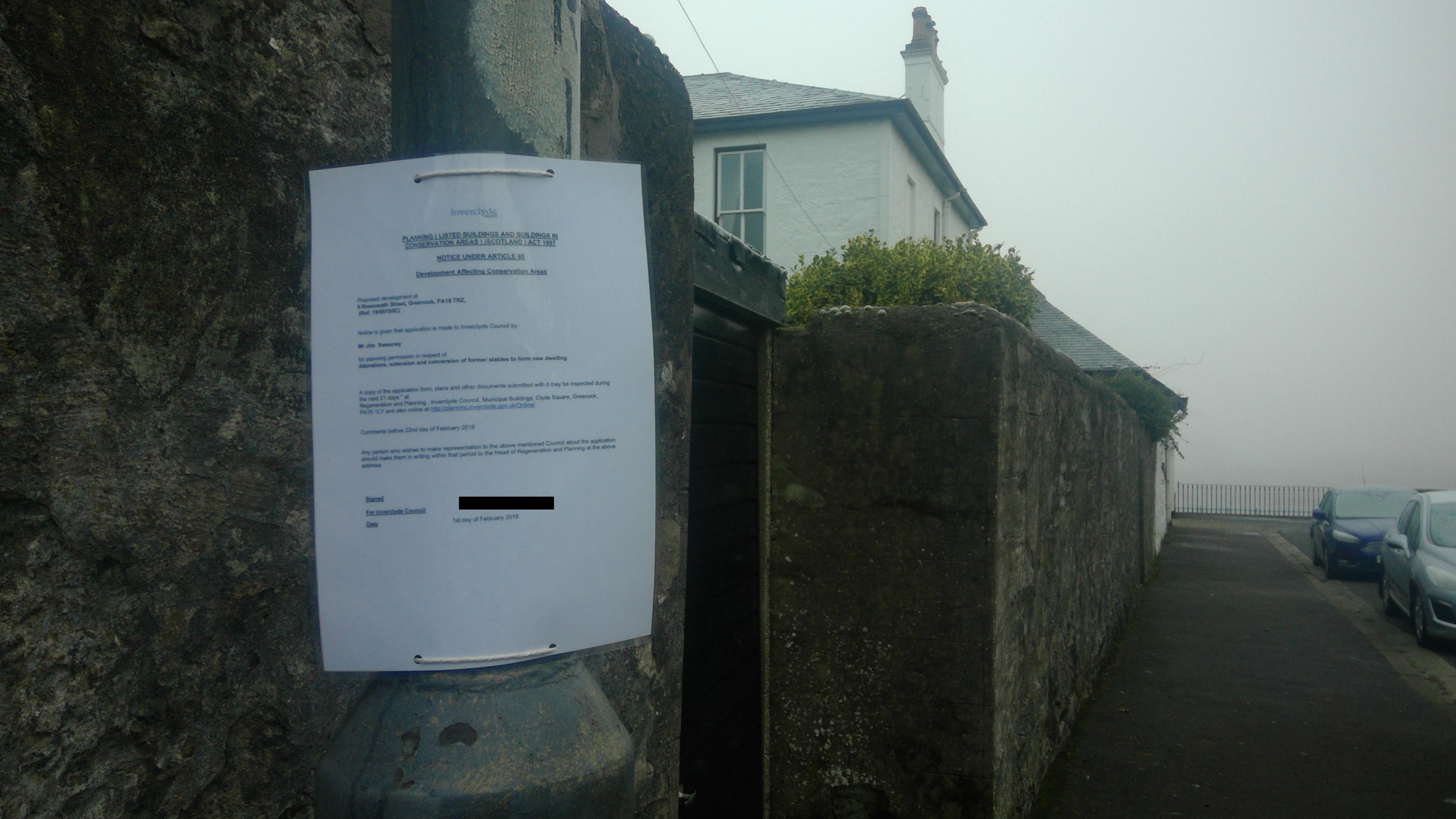












3. APPOINTED OFFICER'S REPORT OF HANDLING DATED 22 MARCH 2019

# Inverclyde

### REPORT OF HANDLING

Report By:

**Carrie Main** 

**Report No:** 

19/0010/IC

Local Application Development

Contact Officer:

01475 712462

Date:

22 March 2019

Subject:

Alterations, extension and conversion of former stables to form new dwelling at

6 Roseneath Street, Greenock

# SITE DESCRIPTION

The application site comprises a former stables/outbuildings situated to the rear of 45 Esplanade/2 and 4 Roseneath Street, at the corner of Roseneath Street and Eldon Street, within the Greenock West End Conservation Area. The site forms a separate plot, described as 6 Roseneath Street. It covers approximately 309 square metres, with its own access taken from the western side of Roseneath Street. The site is generally rectangular in shape with a small projection to the north, which forms a garden area. It is bound by an approximately 2.5 metre high stone wall to the east (Roseneath Street), the south (Eldon Street) and also to the west (the adjoining property). At the northern boundary, an approximately 1.2 metre high timber fence separates the site from the rear garden of the existing house.

Three outbuildings and a shed exist to the western side of the site, covering a total of approximately 86.8 square metres. They comprise of a large brick-built, pitched roof, two-storey outbuilding which is located to the north-western side of the site and adjoins the western boundary wall. The two remaining outbuildings and shed are smaller, single storey, flat roof buildings, which are connected and exist to the south-western side of the site. The remainder of the site forms a cobbled courtyard area.

# **PROPOSAL**

Planning permission was conditionally granted in January 2015 (application reference 15/0024/IC) by the Local Review Body for the change of use and alterations of the former coach house to form a dwelling.

Planning permission is sought to extend and alter the former stables/outbuildings for conversion into a new dwellinghouse. This involves the amalgamation and extension of the outbuildings to enable the dwelling to occupy the western area of the site. The current proposal presents a dwelling of a larger scale and form, location and design. The new dwellinghouse will cover approximately 195 square metres (the previously approved development covered approximately 61 square metres). The two storey element of the large outbuilding will be retained and enlarged by increasing its height by approximately 1 metre. A two-storey extension will be erected to the northern side elevation, which will project by 3 metres, be to a width of 3.4 metres, and extend to a height of 5 metres. A new dormer will project by 3.7 metres from the southern side elevation to a width of 9.2 metres across the upper level southern elevation of the house. A single storey element will be built to the front (eastern) elevation, which will project approximately 4.2 metres from the

front wall, be to a width of 7.7 metres and will extend to a height of 4.2 metres. Three rooflights will be incorporated within the roof of the single storey extension.

The overall design of the house is of a contemporary style incorporating key fenestration to the eastern elevation and a mono-pitched roof over the single storey extension. The external materials comprise of predominately facing brick with sections of timber cladding. The roof over the main two storey element of the building will be covered in slate. The roof over the single storey extension, dormer and the finishing of the dormer cheeks will be covered in metal standing seem. The proposed plan assigns two parking spaces to the south-eastern side of the site.

# **DEVELOPMENT PLAN POLICIES**

# Policy RES1 - Safeguarding the Character and Amenity of Residential Areas

The character and amenity of residential areas, identified on the Proposals Map, will be safeguarded and where practicable, enhanced. Proposals for new residential development will be assessed against and have to satisfy the following criteria:

- (a) compatibility with the character and amenity of the area;
- (b) details of proposals for landscaping;
- (c) proposals for the retention of existing landscape or townscape features of value on the site;
- (d) accordance with the Council's adopted roads guidance and Designing Streets, the Scottish Government's policy statement;
- (e) provision of adequate services; and
- (f) having regard to Supplementary Guidance on Planning Application Advice Notes.

# Policy RES5 - Proposals for Changes to Properties for Residential Use

Proposals for the change of use, sub-division or conversion to properties to create new additional dwelling units, and for the alteration or extension to residential properties, will be assessed against and have to satisfy where appropriate, the following criteria:

- (a) the character and amenity of neighbouring properties;
- (b) impact on the streetscape;
- (c) impact on the character of the existing property;
- (d) accordance with the Council's adopted roads guidance; and having regard to Supplementary Guidance on Planning Application Advice Notes.

# Policy HER1 - Development which Affects the Character of Conservation Areas

Development proposals which affect conservation areas will be acceptable where they are sympathetic to the character, pattern of development and appearance of the area. Such proposals will be assessed having regard to Historic Scotland's SHEP and "Managing Change in the Historic Environment" guidance note series.

Planning Application Advice Note (PAAN) 2 on "Single Plot Residential Development" applies.

**Planning Application Advice Note (PAAN) 3** on "Private and Public Open Space Provision in New Residential Development" applies.

# PROPOSED DEVELOPMENT PLAN POLICIES

# Policy 1 - Creating Successful Places

Inverclyde Council requires all development to have regard to the six qualities of successful places. In preparing development proposals, consideration must be given to the factors set out in Figure 3.

Where relevant, applications will also be assessed against the Planning Application Advice Notes Supplementary Guidance.

# Policy 20 - Residential Areas

Proposals for development within residential areas will be assessed with regard to their impact on the amenity, character and appearance of the area. Where relevant, assessment will include reference to the Council's Planning Application Advice Notes Supplementary Guidance.

# Policy 28 - Conservation Areas

Proposals for development, including demolition within or affecting the setting of a conservation area, are to preserve or enhance the character and appearance of the area. In assessing such proposals regard will be had to any relevant Conservation Area Appraisals or other information relating to the historic or architectural value of the conservation area.

Planning Application Advice Note (PAAN) 2 on "Single Plot Residential Development" applies.

**Planning Application Advice Note (PAAN) 3** on "Private and Public Open Space Provision in New Residential Development" applies.

# CONSULTATIONS

**Head of Environmental and Public Protection (Environmental Health)** – No objections. However, advisory notes are suggested in respect of bin containers, external lighting, sound insulation, site drainage, rats, drains, sewers, construction practices and gull control.

**Head of Service – Roads and Transportation**– In accordance with the National Roads Development Guidelines the proposed development requires a minimum of 2 off-street parking spaces within the site. The applicant has demonstrated 2 spaces will be provided.

# **PUBLICITY**

The application was advertised in the Greenock Telegraph on 1st February 2019 as a development affecting a conservation area.

# SITE NOTICES

A site notice was posted on 1st February 2019 for development affecting a conservation area.

# **PUBLIC PARTICIPATION**

The application was the subject of neighbour notification. One representation was received objecting to the proposal. The concerns raised within the representation received are summarised as follows:

- 1. There is no precedent for any property along the Esplanade with a dwellinghouse abutting its back garden.
- 2. The open outlook from the rear of neighbouring properties will be compromised by the new and expanded dwellinghouse.
- 3. The peacefulness of neighbouring properties rear gardens will be disrupted by the adjacent habitation.

These comments will be addressed within the assessment of the application.

# **ASSESSMENT**

The material considerations in the assessment of this application are the adopted and proposed Inverclyde Local Development Plans, both adopted and proposed Planning Application Advice Notes (PAANs) 2 on "Single Plot Residential Development" and PAANs 3 on "Private and Public Open Space Provision in New Residential Development", the impact on the special character of the Greenock West End Conservation Area with regard to Historic Environment Scotland's (HES) Policy Statement (which supersedes the SHEP) and the "Managing Change in the Historic Environment" guidance note series, the impact on residential amenity, the consultation responses and representation received.

The site is located within an established residential area and within the Greenock West End Conservation Area where Policies RES1 and HER1 of the adopted Plan and Policies 20 and 28 of the proposed Plan apply. Policies RES1 and 20 aim to safeguard the character and amenity of residential areas whilst Policies HER1 and 28 advise on the proposals preserving and enhancing the Conservation Area with regard to Historic Environment Scotland's policy and guidance. The HES guidance note of most relevance to the assessment of this application will be the note on "Setting" which advises that a physical change in the Conservation Area does not necessarily need to replicate its surroundings, however development which does not respect the scale, design and detailing of existing buildings will not generally be supported. Policy RES5 sets out criteria to guide conversion of properties to create a new additional dwelling unit. Policy 1 of the proposed Plan requires development to have regard to the six qualities of successful places, taking account of the factors set out in Figure 3. In this case, the relevant factors are those relating to distinctiveness in terms of reflecting urban form and contributing positively to historic buildings and places. Both adopted and proposed PAAN2s and PAAN3s provide specific guidance on single plot residential development and advise that new residential properties should reflect the established density and pattern of development in respect of plot sizes, proportions of built ground to garden ground, distance to boundaries, the established street frontage, building height, roof design, use of materials and colours.

It is recognised that the Greenock West End Conservation Area is characterised by substantial villas set in large gardens. The predominant building pattern within this part of the Conservation Area features large dwellinghouses within large plots with their main aspect to the Esplanade and their rear gardens extending to Eldon Street. The outbuildings' position, scale and design reflect their historical status as subordinate buildings associated with the main house, which has remained unaltered. In their current form, the buildings form an established feature within their immediate surroundings. As a separate plot, the application site is smaller than that generally prevailing in the immediate locality and furthermore, the proposal seeks to significantly enlarge and alter the existing built form. I consider this to have a significant bearing upon the assessment of this proposal.

The proposed form of the dwelling presents an approximately 108.2 square metre expansion of the existing built form, occupying approximately 50% of the site. I acknowledge that planning permission has been granted for alterations and extension of the outbuildings to form a dwelling which covers approximately 61 square metres, occupying approximately 21% of the site. This proposal therefore presents a significant size increase. The creation of a two storey extension, single storey extension, large dormer and increase in height of the existing building significantly alters the appearance of the existing built form and bears no relationship to the scale of the built form currently on site. This will be particularly evident when viewed from the properties on the opposite side of Eldon Street. The dwelling will also create an unprecedented frontage onto Roseneath Street. As a result of these factors, I consider the development to threaten the uniform, historical pattern and density of development which defines the special characteristics of this part of the Conservation Area. Ultimately, it does not reflect the plot size, proportion of built ground to garden ground, distance to boundaries and the established street frontage. Overdevelopment will also be resultant as there is lack of garden ground associated with the new dwelling to ensure acceptable amenity for its residents.

In considering design, whilst the retention and conversion of large outbuilding is welcomed, the proposed alterations offer little consistency with the traditional built form of the buildings within this area, which also defines the special characteristics of the Conservation Area. It instead incorporates modern materials, and in the case of the single storey extension, modern roof design, which is not considered to reflect the local architecture, nor preserve or enhance the special historic characteristics of the area.

Criterion (d) of Policies RES1 and RES5 require assessment against the Council's Roads Development Guide. The Head of Service – Roads and Transportation has confirmed that the parking provision within the site is suitable.

Turning to the representation received but not yet addressed within my assessment, the comment regarding no precedent for development of this type is noted, however, each application is considered on a case by case basis on individual merit. The impact on the outlook from neighbouring properties is not a material planning consideration and therefore not relevant in the assessment and determination of this application. Any disturbance that the new property may cause to the peacefulness of the area is treated as speculative with no evidence that its residential use could cause a detrimental impact to neighbour amenity to such a degree that could justify an impediment to development. In any case, any issues in respect of excessive noise would be directed to the Head of Environmental and Public Protection (Environmental Health). Following consultation, the Head of Environmental and Public Protection (Environmental Health) offered no objection to the proposal.

In conclusion, the proposal would compromise the historical pattern of development, urban form and high quality traditional design which gave rise to the designation of the Greenock West End Conservation Area, the overall character and amenity of the existing property and the established residential area. As such, I consider the proposal to be contrary to adopted Plan Policies RES1 criteria (a) and (f); RES5 criteria (a), (b), (c) and (d); HER1 and proposed Plan Policies 1, 20 and 28 alongside Historic Environment Scotland's policy and guidance and the guidance set out within both PAAN2s and PAAN3s. As such the proposal cannot be supported.

# RECOMMENDATION

That the application be refused.

# Reasons

- 1. The proposal by virtue of scale, form and design would adversely impact upon the historical pattern of development and high quality traditional design which gave rise to the designation of the Greenock West End Conservation Area. As such, I consider the proposal to be contrary to adopted Plan Policies HER1, RES1 criteria (a) and (f), RES5 criteria (a), (b), (c) and (d); and proposed Plan Policies 1, 20 and 28.
- The proposal does not reflect the plot size, proportion of built ground to garden ground, distances to boundaries, established street frontage, roof design and use of materials and colours of properties within the immediate locality. The proposal therefore presents conflicts with the guidance within both adopted and proposed PAAN2s and PAAN3s.
- 3. The proposal is contrary to Historic Environment Scotland's Policy Statement as it does not seek to preserve or enhance the characteristics of the Conservation Area nor manage change to the historic environment with intelligence and understanding. Furthermore, it is not supported by the "Managing Change in the Historic Environment" guidance note on "Setting" which advises that development which does not respect the scale, design and detailing of existing buildings will not generally be supported.

# Signed: Carrie Main Case Officer Stuart Jamieson Head of Regeneration and Planning

4. ADOPTED PLANNING APPLICATION ADVICE NOTES 2 AND 3 - SINGLE PLOT RESIDENTIAL DEVELOPMENT AND PRIVATE AND PUBLIC OPEN SPACE PROVISION IN NEW RESIDENTIAL DEVELOPMENT

# PLANNING APPLICATION ADVICE NOTES

Planning Application Advice Note No. 2

# SINGLE PLOT RESIDENTIAL DEVELOPMENT

There is a constant demand to erect single houses, often within the grounds of large private gardens and occasionally on small derelict or undeveloped areas of ground. These developments are often beneficial, providing additional housing in sustainable locations and removing derelict and untidy sites from the streetscene.

This Advice Note provides guidance on the issues that are considered in determining planning applications for this type of development.

# Infill plots will be considered with reference to the following:

- The plot size should reflect those in the immediate locality.
- The proportion of the built ground to garden ground should reflect that in the immediate locality.
- The distance of the building to garden boundaries should reflect that in the immediate locality.
- The established street front building line should be followed.
- The proposed building height, roof design, use of materials and colours should reflect those in the immediate locality.

- Ground level window positions should comply with the window intervisibilty guidance. Windows on side elevations should be avoided where they offer a direct view of neighbouring rear/private gardens, but bathroom windows fitted with obscure glazing will be acceptable. Boundary screening of appropriate height may be considered where the design and impact on neighbouring residential amenity is deemed acceptable.
- Windows of habitable rooms above ground level should comply with the window intervisibilty guidance. Windows on side elevations will only be permitted if the distance to the nearest boundary exceeds 9.0 metres, if there is no direct view of neighbouring rear/private gardens or if it is a bathroom window fitted with obscure glazing.
- The level of on site car parking should be comparable with the established pattern in the street and be capable of being implemented without detriment to road safety.

# **Applications in Conservation Areas**

The Greenock West End and Kilmacolm Conservation Areas are characterised by substantial villas set in large gardens. Understandably, there has been pressure for infill residential development in these areas. Historic Scotland's Scottish Historic Environment Policy explains the Government's position. The Scottish Government requires the historic environment to be cared for, protected and enhanced. Development which does not respect the scale, design and detailing of existing buildings will not generally be supported.

# Applications in the grounds of listed buildings

New development within the grounds of listed buildings must have regard to the following:

- The listed building should be maintained as the visually prominent building.
- The principal elevations of the listed building should remain visible from all key viewpoints. New building should not breach any close formal relationship between the listed building and traditional outbuildings.
- Formal gardens should not be affected.
- Developments in front gardens which damage buildings to street relationships will not be supported.
- If a listed building is proposed to be upgraded as part of any development, work requires to be implemented to the listed building as the first stage or as part of an agreed phasing scheme.

# **Trees**

Some infill sites require tree felling to enable development. The Town and Country Planning (Tree Preservation Orders and Trees in Conservation Areas) (Scotland) Regulations 2010 deem that in all but exceptional circumstances, the consent of the Council is required to fell or lop any tree covered by a TPO (Tree Preservation Order) or within a Conservation Area. The promotion of TPOs is an ongoing process and, in assessing applications for development, the

# PLANNING APPLICATION ADVICE NOTES

Council has a duty to consider the visual impact which would result if tree felling is required.

# Window intervisibilty

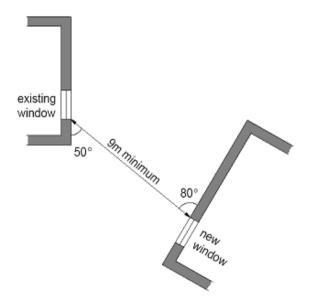
The table to the right details acceptable levels of window to window intervisibility. The distances are taken from the shortest point between the windows.



### Minimum Window to Window Distances (metres)

Angle at window of house/extension etc. to be erected not more than:

not		90°	80°	70°	60°	50°	40°	30°	20°	10°	0°
house	90°	18	18	18	18	13	9	6	4	3	2
	80°	18	18	18	13	9	6	4	3	2	-
the	70°	18	18	13	9	6	4	3	2	-	-
Angle at window of any other house more than:	60°	18	13	9	6	4	3	2	-	-	-
	50°	13	9	6	4	3	2	-	-	-	-
	40°	9	6	4	3	2	-	-	-	-	-
	30°	6	4	3	2	-	-	-	-	-	-
	20°	4	3	2	-	-	-	-	-	-	-
Angle more t	10°	3	2	-	-	-	-	-	-	-	-
Αğ	0°	2	-	-	-	-	-	-	_	-	-



# PLANNING APPLICATION ADVICE NOTES

Planning Application Advice Note No. 3

# PRIVATE and PUBLIC OPEN SPACE PROVISION in NEW RESIDENTIAL DEVELOPMENT

Open space provides two important functions; it contributes to "Placemaking", providing space around and setting for buildings helping to establish the impression of an area, and it can be used to provide areas for outdoor leisure.

This Advice Note provides guidance on the required levels of public open space and private garden ground that should be included in new residential developments.

# Types of development

No two sites are the same and residential development can range from the single house to sites in excess of 100 units. The standards required vary depending upon the scale of the development. The following definitions apply:

# SMALL SCALE INFILL, INCLUDING SINGLE PLOTS

• 10 houses or fewer in a vacant / redevelopment site within a built up area.

### LARGE SCALE INFILL

• more than 10 houses in a vacant / redevelopment site within a built up area.

### **GREENFIELD / EDGE OF TOWN**

• the development of a site on the edge of or outside a town or village.

### **FLATTED INFILL**

• the development of a block of flats, irrespective of number of units, on a vacant / redevelopment site within a built up area.

# FLATTED DEVELOPMENT WITHIN A LARGE SCALE INFILL OR GREENFIELD / EDGE OF TOWN SITE

• the development of a block of flats, irrespective of number of units, as part of a larger infill development within a town or village, or on a greenfield / edge of town or village site.

### Private Garden Ground

# SMALL SCALE INFILL DEVELOPMENTS, INCLUDING SINGLE PLOTS

• new development should accord with the established density and pattern of development in the immediate vicinity with reference to front and rear garden sizes and distances to plot boundaries.

### FLATTED INFILL DEVELOPMENTS

• flats should reflect the existing scale of buildings and townscape in the immediate environs. Open space need only be provided where surplus land is available following the provision of any off-street parking required.

# LARGE SCALE (INFILL) OR GREENFIELD / EDGE OF SETTLEMENT SITE

- the following minimum sizes shall apply:
- Rear / private garden depth 9 metres, although where the rear garden does not back onto residential property, this may be reduced if an area of screened side garden of size equivalent

to a rear garden with a 9 metre depth can be provided.

- Front / public garden depth 6 metres.
- Distance from house to side boundary 2 metres.
- Distance from house to side boundary when the house has an attached garage - 3 metres.

# FLATTED WITHIN A LARGE SCALE INFILL OR GREENFIELD / EDGE OF SETTLEMENT SITE

• 10 square metres per bedspace based upon an occupancy rate of two persons per double bedroom and one person per single bedroom.

# **Public Open Space**

In developments other than small scale and flatted infill sites, public open space is required to be provided to achieve both an appropriate landscape setting for the development and play space.

In such circumstances the following criteria will apply:

- Public open space should be provided at the indicative ratio of 1.64 ha per 1000 population. Population estimates are based upon occupancy rates of two persons per double bedroom and one person per single bedroom.
- It will be the responsibility of the developer to equip the play areas. Children's play areas and kickabout areas should comprise 0.32 ha per 1000 population.

- Developers may request that the Council take over maintenance of the open space and play areas. The decision is at the discretion of the Council, and will require the following criteria to be achieved:
- The design and layout of play equipment and safety surface shall be of a design agreed with the Council as part of the planning application process.
- That an accredited play area inspector confirm the conformity of the design and installation to the relevant standard prevailing at the time.
- 12 months defects liabilities and warranties shall apply.
- The land and any associated assets are disponed to the Council free of any charges or fees.
- That a sum equal to 10 years maintenance of the site is paid to the Council in advance.
- Where the developer selects not to pass maintenance to the Council, it will be a requirement for the obtaining of planning permission that the developer passes ownership and maintenance of all open space and play equipment to a management company. A bond to cover the cost of maintenance and replacement over a 10 year period will also require to be provided.

#### **Location of Play Areas**

- Play areas should be located to ensure that they are overlooked, but at the same time must be positioned at least 10 metres distant from the boundary of the nearest residence.
- Where developments are located in close proximity to established parks or play areas, the Council may, in appropriate cases, consider as an alternative to on-site provision of play equipment the supplementing, at the expense of the developer, of existing play equipment in the nearby park or play area. This, however, will not absolve the developer of the requirement to provide amenity landscaped areas to enhance the setting of the development. Toddler play provision may not be required when the developer provides flat rear/private garden ground in excess of 9 metres.



10

5. PROPOSED PLANNING APPLICATION ADVICE NOTES 2 AND 3 - SINGLE PLOT RESIDENTIAL DEVELOPMENT AND PRIVATE AND PUBLIC OPEN SPACE PROVISION IN NEW RESIDENTIAL DEVELOPMENT

Planning Application Advice Note No. 2

# SINGLE PLOT RESIDENTIAL DEVELOPMENT

There is a constant demand to erect single houses, often within the grounds of large private gardens and occasionally on small derelict or undeveloped areas of ground. These developments are often beneficial, providing additional housing in sustainable locations and removing derelict and untidy sites from the streetscene.

This Advice Note provides guidance on the issues that are considered in determining planning applications for this type of development.

# Infill plots will be considered with reference to the following:

- The plot size should reflect those in the immediate locality.
- The proportion of the built ground to garden ground should reflect that in the immediate locality.
- The distance of the building to garden boundaries should reflect that in the immediate locality.
- The established street front building line should be followed.
- The proposed building height, roof design, use of materials and colours should reflect those in the immediate locality.

- Ground level window positions should comply with the window intervisibilty guidance. Windows on side elevations should be avoided where they offer a direct view of neighbouring rear/private gardens, but bathroom windows fitted with obscure glazing will be acceptable. Boundary screening of appropriate height may be considered where the design and impact on neighbouring residential amenity is deemed acceptable.
- Windows of habitable rooms above ground level should comply with the window intervisibilty guidance. Windows on side elevations will only be permitted if the distance to the nearest boundary exceeds 9.0 metres, if there is no direct view of neighbouring rear/private gardens or if it is a bathroom window fitted with obscure glazing.
- The level of on site car parking should be comparable with the established pattern in the street and be capable of being implemented without detriment to road safety.

#### **Applications in Conservation Areas**

The Greenock West End and Kilmacolm Conservation Areas are characterised by substantial villas set in large gardens. Understandably, there has been pressure for infill residential development in these areas. Historic Environment Scotland's Policy Statement explains the Government's position. The Scottish Government requires the historic environment to be cared for, protected and enhanced. Development which does not respect the scale, design and detailing of existing buildings will not generally be supported.

#### Applications in the grounds of listed buildings

New development within the grounds of listed buildings must have regard to the following:

- The listed building should be maintained as the visually prominent building.
- The principal elevations of the listed building should remain visible from all key viewpoints. New building should not breach any close formal relationship between the listed building and traditional outbuildings.
- Formal gardens should not be affected.
- Developments in front gardens which damage buildings to street relationships will not be supported.
- If a listed building is proposed to be upgraded as part of any development, work requires to be implemented to the listed building as the first stage or as part of an agreed phasing scheme.

#### **Trees**

Some infill sites require tree felling to enable development. The Town and Country Planning (Tree Preservation Orders and Trees in Conservation Areas) (Scotland) Regulations 2010 deem that in all but exceptional circumstances, the consent of the Council is required to fell or lop any tree covered by a TPO (Tree Preservation Order) or within a Conservation Area. The promotion of TPOs is an ongoing process and, in assessing applications for development, the

Council has a duty to consider the visual impact which would result if tree felling is required.

#### Window intervisibilty

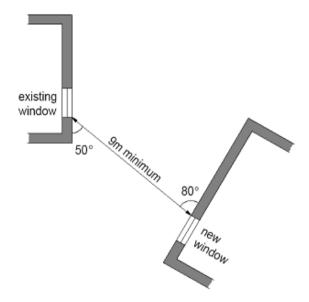
The table to the right details acceptable levels of window to window intervisibility. The distances are taken from the shortest point between the windows.



#### Minimum Window to Window Distances (metres)

## Angle at window of house/extension etc. to be erected not more than:

ē		90°	80°	70°	60°	50°	40°	30°	20°	10°	0°
house	90°	18	18	18	18	13	9	6	4	3	2
	80°	18	18	18	13	9	6	4	3	2	-
other	70°	18	18	13	9	6	4	3	2	-	-
any o	60°	18	13	9	6	4	3	2	-	-	-
of a	50°	13	9	6	4	3	2	-	-	-	-
× o	40°	9	6	4	3	2	-	-	-	-	-
window n:	30°	6	4	3	2	-	-	-	-	-	-
at ha	20°	4	3	2	_	-	-	-	_	-	-
Angle more t	10°	3	2	-	-	-	-	-	-	-	-
A E	0°	2	-	-	-	-	-	-	-	-	-



Planning Application Advice Note No. 3

# PRIVATE and PUBLIC OPEN SPACE PROVISION in NEW RESIDENTIAL DEVELOPMENT

Open space provides two important functions; it contributes to "Placemaking", providing space around and setting for buildings helping to establish the impression of an area, and it can be used to provide areas for outdoor leisure.

This Advice Note provides guidance on the required levels of public open space and private garden ground that should be included in new residential developments.

#### Types of development

No two sites are the same and residential development can range from the single house to sites in excess of 100 units. The standards required vary depending upon the scale of the development. The following definitions apply:

#### SMALL SCALE INFILL, INCLUDING SINGLE PLOTS

• 10 houses or fewer in a vacant / redevelopment site within a built up area.

#### LARGE SCALE INFILL

• more than 10 houses in a vacant / redevelopment site within a built up area.

#### **GREENFIELD / EDGE OF TOWN**

• the development of a site on the edge of or outside a town or village.

#### **FLATTED INFILL**

• the development of a block of flats, irrespective of number of units, on a vacant / redevelopment site within a built up area.

## FLATTED DEVELOPMENT WITHIN A LARGE SCALE INFILL OR GREENFIELD / EDGE OF TOWN SITE

• the development of a block of flats, irrespective of number of units, as part of a larger infill development within a town or village, or on a greenfield / edge of town or village site.

#### **Private Garden Ground**

## SMALL SCALE INFILL DEVELOPMENTS, INCLUDING SINGLE PLOTS

• new development should accord with the established density and pattern of development in the immediate vicinity with reference to front and rear garden sizes and distances to plot boundaries.

#### FLATTED INFILL DEVELOPMENTS

• flats should reflect the existing scale of buildings and townscape in the immediate environs. Open space need only be provided where surplus land is available following the provision of any off-street parking required.

## LARGE SCALE (INFILL) OR GREENFIELD / EDGE OF SETTLEMENT SITE

- the following minimum sizes shall apply:
- Rear / private garden depth 9 metres, although where the rear garden does not back onto residential property, this may be reduced if an area of screened side garden of size equivalent

to a rear garden with a 9 metre depth can be provided.

- Front / public garden depth 6 metres.
- Distance from house to side boundary 2 metres.
- Distance from house to side boundary when the house has an attached garage - 3 metres.

## FLATTED WITHIN A LARGE SCALE INFILL OR GREENFIELD / EDGE OF SETTLEMENT SITE

• 10 square metres per bedspace based upon an occupancy rate of two persons per double bedroom and one person per single bedroom.

#### **Public Open Space**

In developments other than small scale and flatted infill sites, public open space is required to be provided to achieve both an appropriate landscape setting for the development and play space.

In such circumstances the following criteria will apply:

- Public open space should be provided at the indicative ratio of 1.64 ha per 1000 population. Population estimates are based upon occupancy rates of two persons per double bedroom and one person per single bedroom.
- It will be the responsibility of the developer to equip the play areas. Children's play areas and kickabout areas should comprise 0.32 ha per 1000 population.

- Developers may request that the Council take over maintenance of the open space and play areas. The decision is at the discretion of the Council, and will require the following criteria to be achieved:
- The design and layout of play equipment and safety surface shall be of a design agreed with the Council as part of the planning application process.
- That an accredited play area inspector confirm the conformity of the design and installation to the relevant standard prevailing at the time.
- 12 months defects liabilities and warranties shall apply.
- The land and any associated assets are disponed to the Council free of any charges or fees.
- That a sum equal to 10 years maintenance of the site is paid to the Council in advance.
- Where the developer selects not to pass maintenance to the Council, it will be a requirement for the obtaining of planning permission that the developer passes ownership and maintenance of all open space and play equipment to a management company. A bond to cover the cost of maintenance and replacement over a 10 year period will also require to be provided.

#### **Location of Play Areas**

- Play areas should be located to ensure that they are overlooked, but at the same time must be positioned at least 10 metres distant from the boundary of the nearest residence.
- Where developments are located in close proximity to established parks or play areas, the Council may, in appropriate cases, consider as an alternative to on-site provision of play equipment the supplementing, at the expense of the developer, of existing play equipment in the nearby park or play area. This, however, will not absolve the developer of the requirement to provide amenity landscaped areas to enhance the setting of the development. Toddler play provision may not be required when the developer provides flat rear/private garden ground in excess of 9 metres.



6. PLANNING APPLICATION AND PLAN, APPOINTED OFFICER'S REPORT OF HANDLING AND DECISION NOTICE IN RELATION TO PLANNING APPLICATION 15/0024/IC



Municipal Buildings Clyde Square Greenock PA15 1LY Tel: 01475 712 406 Fax: 01475 712 468 Email: planning.dlm@inverclyde.gov.uk Applications cannot be validated until all necessary documentation has been submitted and the required fee has been paid. Thank you for completing this application form: ONLINE REFERENCE 000110091-001 The online ref number is the unique reference for your online form only. The Planning Authority will allocate an Application Number when your form is validated. Please quote this reference if you need to contact the Planning Authority about this application. Type of Application What is this application for? Please select one of the following: \* We strongly recommend that you refer to the help text before you complete this section. Application for Planning Permission (including changes of use and surface mineral working) Application for Planning Permission in Principle Further Application, (including renewal of planning permission, modification, variation or removal of a planning condition etc) Application for Approval of Matters specified in conditions **Description of Proposal** Please describe the proposal including any change of use: \* (Max 500 characters) Proposed conversion of former coach house to dwelling Is this a temporary permission? \* Yes V No If a change of use is to be included in the proposal has it already taken place? (Answer 'No' if there is no change of use.)  $^{\star}$ Yes V No Have the works already been started or completed? \* No Yes - Started Yes - Completed **Applicant or Agent Details** Are you an applicant, or an agent? \* (An agent is an architect, consultant or someone else acting on behalf of the applicant in connection with this application) ☐ Applicant ✓ Agent

Agent Details					
Please enter Agent details					
Company/Organisation:	Canata & Seggie	You must enter a Building Na both:*	ame or Number, or		
Ref. Number:		Building Name:			
First Name: *	Victor	Building Number:	7		
Last Name: *	Canata	Address 1 (Street): *	Union Street		
Telephone Number: *	01475 784517	Address 2:			
Extension Number:		Town/City: *	Greenock		
Mobile Number:		Country: *	Scotland		
Fax Number:		Postcode: *	PA16 8NY		
Email Address: *	info@canseg.co.uk				
Is the applicant an individual o	r an organisation/corporate entity? *				
Individual Organisa	ation/Corporate entity				
Applicant Details	6				
Please enter Applicant details					
Title: *	Mr	You must enter a Building Na both:*	ame or Number, or		
Other Title:		Building Name:	Arklay		
First Name: *	John	Building Number:			
Last Name: *	Pow	Address 1 (Street): *	Main Street		
Company/Organisation:		Address 2:			
Telephone Number:		Town/City: *	Inverkip		
Extension Number:		Country: *	Scotland		
Mobile Number:		Postcode: *	PA16 0AS		
Fax Number:					
Email Address:					

Site Address D	etails					
Planning Authority: Inverclyde Council						
Full postal address of the site (including postcode where available):						
Address 1:	45	Address 5:				
Address 2:	ESPLANADO	Town/City/Settlement:	GREENOCK			
Address 3:		Post Code:	PALG TRY			
Address 4:						
Please identify/describe the	e location of the site or sites.					
FORMER REAR OF	COACH HOUSE F AS ESPLA	E AT GROWN WADE, GREE	D TO THE NOCK, PALG TRY			
Northing 6777	99	Easting 22	6276			
Pre-Application Discussion  Have you discussed your proposal with the planning authority? *   Yes No						
Pre-Application Discussion Details						
In what format was the feedback given? *						
agreement (note 1) is curren	tly in place or if you are currently		vided this feedback. If a processing t with the planning authority, please (Max 500 characters)			
Pre application discussions with Michael Martin.						
Title:	Mr	Other title:				
First Name:	Michael	Last Name:	Martin			
Correspondence Reference Date (dd/mm/yyyy):			20/10/14			
Note 1. A processing agreement involves setting out the key stages involved in determining a planning application, identifying what information is required and from whom and setting timescales for the delivery of various stages of the process.						
Site Area						
Please state the site area: 312.00						
Please state the measurement type used:  Hectares (ha)  Square Metres (sq.m)						

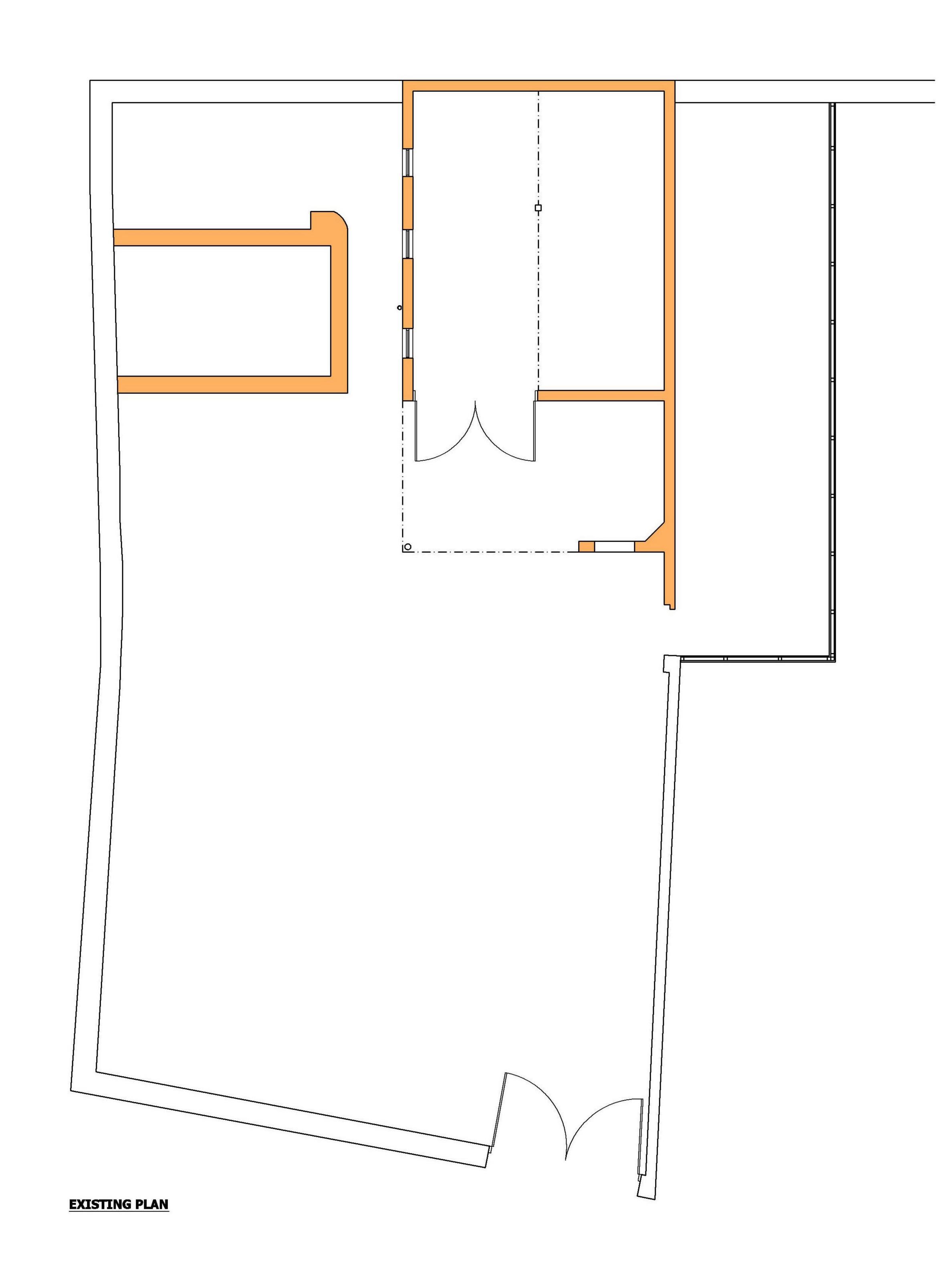
Existing Use				
Please describe the current or most recent use: (Max 500 characters)				
Coach house associated with 45 Esplanade, Greenock.				
Access and Parking				
Are you proposing a new or altered vehicle access to or from a public road? *				
If Yes please describe and show on your drawings the position of any existing, altered or new access points, highlighting the changes you propose to make. You should also show existing footpaths and note if there will be any impact on these.				
Are you proposing any changes to public paths, public rights of way or affecting any public rights of access? * Yes 🔽 No				
If Yes please show on your drawings the position of any affected areas highlighting the changes you propose to make, including arrangements for continuing or alternative public access.				
How many vehicle parking spaces (garaging and open parking) currently exist on the application 3				
How many vehicle parking spaces (garaging and open parking) do you propose on the site (i.e. the total of existing and any new spaces or a reduced number of spaces)? *				
Please show on your drawings the position of existing and proposed parking spaces and identify if these are for the use of particular types of vehicles (e.g. parking for disabled people, coaches, HGV vehicles, cycle spaces).				
Water Supply and Drainage Arrangements				
Will your proposal require new or altered water supply or drainage arrangements? *				
Are you proposing to connect to the public drainage network (eg. to an existing sewer)? *				
Yes – connecting to public drainage network				
No – proposing to make private drainage arrangements				
Not Applicable – only arrangements for water supply required				
Do your proposals make provision for sustainable drainage of surface water?  (e.g. SUDS arrangements) *  Yes   No				
Note: -				
Please include details of SUDS arrangements on your plans				
Selecting 'No' to the above question means that you could be in breach of Environmental legislation.				
Are you proposing to connect to the public water supply network? *				
✓ Yes				
No, using a private water supply				
No connection required				
If No, using a private water supply, please show on plans the supply and all works needed to provide it (on or off site).				


Assessment of Flood Risk
Is the site within an area of known risk of flooding? *
If the site is within an area of known risk of flooding you may need to submit a Flood Risk Assessment before your application can be determined. You may wish to contact your Planning Authority or SEPA for advice on what information may be required.
Do you think your proposal may increase the flood risk elsewhere? *
Trees
Are there any trees on or adjacent to the application site? *
If Yes, please mark on your drawings any trees, known protected trees and their canopy spread close to the proposal site and indicate if any are to be cut back or felled.
Waste Storage and Collection
Do the plans incorporate areas to store and aid the collection of waste (including recycling)? *
If Yes or No, please provide further details:(Max 500 characters)
Garden ground provides more than sufficient are for bin storage.
Residential Units Including Conversion
Does your proposal include new or additional houses and/or flats? *
How many units do you propose in total? *
Please provide full details of the number and types of units on the plans. Additional information may be provided in a supporting statement.
All Types of Non Housing Development - Proposed New Floorspace
Does your proposal alter or create non-residential floorspace? * Yes V No
Does your proposal alter or create non-residential floorspace? * Yes V No  Schedule 3 Development
Schedule 3 Development  Does the proposal involve a form of development listed in Schedule 3 of the Town and Country  Vec.   No.   Dept. Known
Schedule 3 Development  Does the proposal involve a form of development listed in Schedule 3 of the Town and Country Planning (Development Management Procedure (Scotland) Regulations 2013 *  If yes, your proposal will additionally have to be advertised in a newspaper circulating in the area of the development. Your planning authority will do this on your behalf but will charge you a fee. Please check the planning authority's website for advice on the
Schedule 3 Development  Does the proposal involve a form of development listed in Schedule 3 of the Town and Country Planning (Development Management Procedure (Scotland) Regulations 2013 *  If yes, your proposal will additionally have to be advertised in a newspaper circulating in the area of the development. Your planning authority will do this on your behalf but will charge you a fee. Please check the planning authority's website for advice on the additional fee and add this to your planning fee.  If you are unsure whether your proposal involves a form of development listed in Schedule 3, please check the Help Text and

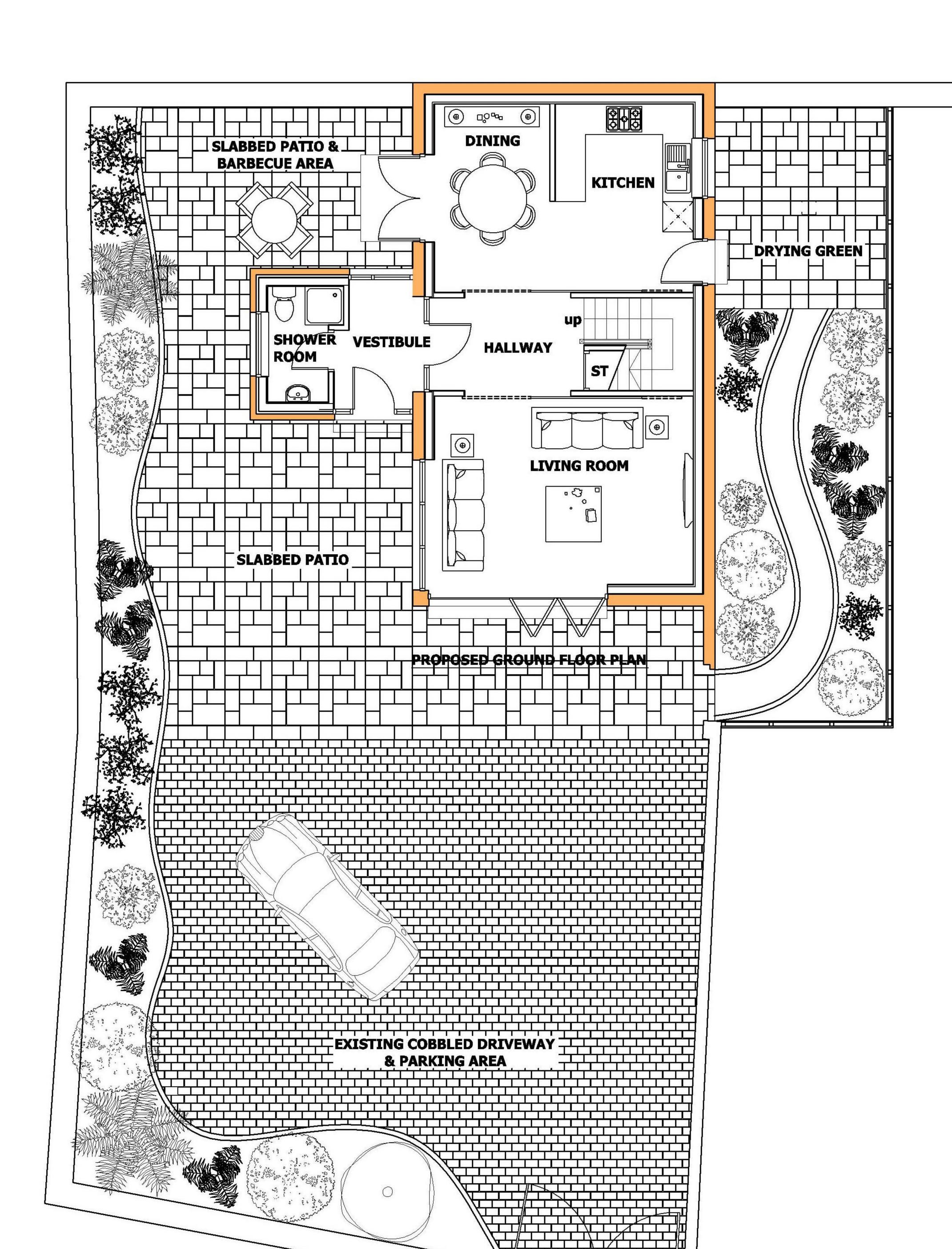
Certificates and Notices						
CERTIFICATE AND NOTICE UNDER REGULATION 15 – TOWN AND COUNTRY PLANNING (DEVELOPMENT MANAGEMENT PROCEDURE) (SCOTLAND) REGULATIONS 2013						
	One Certificate must be completed and submitted along with this application form. This is most usually Certificate A, Form 1, Certificate B, Certificate C or Certificate E.					
Are you/the applic	Are you/the applicant the sole owner of ALL the land ? *					
Is any of the land	part of an agricultural holding? *	☐ Yes ✓ No				
Are you able to ic	Are you able to identify and give appropriate notice to ALL the other owners? *					
Certificate	e Required					
The following Lar	nd Ownership Certificate is required to complete this section of the proposal:					
Certificate B						
Certificate	es					
The certificate yo tenants that you h	The certificate you have selected requires you to distribute copies of the Notice 1 document below to all of the Owners/Agricultural tenants that you have provided, before you can complete your certificate.					
Notice 1 is Required						
✓ I understand my obligations to provide the above notice(s) before I can complete the certificates. *						
Land Ow	nership Certificate					
Certificate and No Regulations 2013	otice under Regulation 15 of the Town and Country Planning (Development Management Proced	ure) (Scotland)				
I hereby certify th	at -					
(1) - No person other than myself/the applicant was an owner [Note 4] of any part of the land to which the application relates at the beginning of the period of 21 days ending with the date of the accompanying application;						
or – (1) - I have/The A days ending with	applicant has served notice on every person other than myself/the applicant who, at the beginning the date of the accompanying application was owner [Note 4] of any part of the land to which the	of the period of 21 application relates.				
Name:	Mr John Pow					
Address:	Trustee for the late Dr. A. A Pow, Arklay, Main Street, Inverkip, Scotland, PA16 0AS					
Date of Service o	f Notice: * 29/01/15					

(2) - None of the land to which the application relates constitutes or forms part of an agricultural holding;				
or –				
(2) - The land or part of the land to which the application relates constitutes or forms part of an agricultural holding and I have/the applicant has served notice on every person other than myself/himself who, at the beginning of the period of 21 days ending with the date of the accompanying application was an agricultural tenant. These persons are:				
Name:				
Address:				
Date of Service of Notice: *				
Signed: Victor Canata				
On behalf of: Mr John Pow				
Date: 29/01/2015				
Checklist - Application for Planning Permission				
Town and County Planning (Scotland) Act 1997				
The Town and Country Planning (Development Management Procedure) (Scotland) Regulations 2013				
Please take a few moments to complete the following checklist in order to ensure that you have provided all the necessary information in support of your application. Failure to submit sufficient information with your application may result in your application being deemed invalid. The planning authority will not start processing your application until it is valid.				
a) If this is a further application where there is a variation of conditions attached to a previous consent, have you provided a statement to that effect? *				
Yes No V Not applicable to this application				
b) If this is an application for planning permission or planning permission in principal where there is a crown interest in the land, have you provided a statement to that effect? *				
Yes No Vo Not applicable to this application				
c) If this is an application for planning permission, planning permission in principle or a further application and the application is for development belonging to the categories of national or major developments (other than one under Section 42 of the planning Act), have you provided a Pre-Application Consultation Report? *				
Yes No No Not applicable to this application				
Town and County Planning (Scotland) Act 1997				
The Town and Country Planning (Development Management Procedure) (Scotland) Regulations 2013				
d) If this is an application for planning permission and the application relates to development belonging to the categories of national or major developments and you do not benefit from exemption under Regulation 13 of The Town and Country Planning (Development Management Procedure) (Scotland) Regulations 2013, have you provided a Design and Access Statement? *				
Yes No V Not applicable to this application				
e) If this is an application for planning permission and relates to development belonging to the category of local developments (subject to regulation 13. (2) and (3) of the Development Management Procedure (Scotland) Regulations 2013) have you provided a Design Statement? *				
Yes No No Not applicable to this application				
f) If your application relates to installation of an antenna to be employed in an electronic communication network, have you provided an ICNIRP Declaration? *				
Yes No Not applicable to this application				

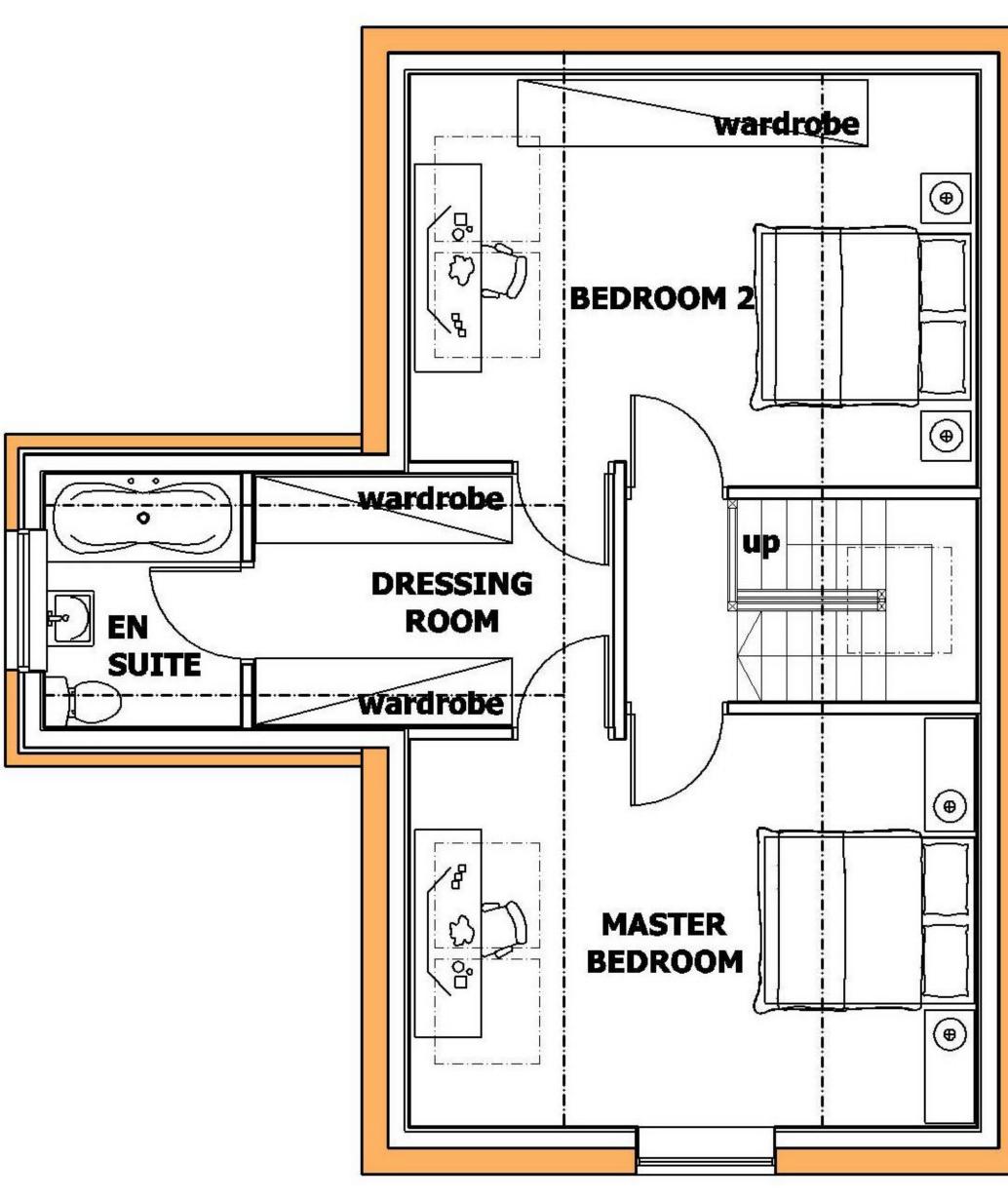
g) If this is an application for plan conditions or an application for m	ning permission, planning permission in principle, an application fineral development, have you provided any other plans or drawir	for approval of matters specified in ngs as necessary:		
Site Layout Plan or Block p	olan.			
Elevations.				
✓ Floor plans.				
Cross sections.				
Roof plan.				
Master Plan/Framework Plan	an.			
Landscape plan.				
Photographs and/or photor	montages.			
Other.				
Provide copies of the following do	ocuments if applicable:			
A copy of an Environmental State	ement. *	☐ Yes ✓ N/A		
A Design Statement or Design ar	nd Access Statement. *	Yes N/A		
A Flood Risk Assessment. *		Yes N/A		
A Drainage Impact Assessment (	including proposals for Sustainable Drainage Systems). *	Yes N/A		
Drainage/SUDS layout. *		Yes N/A		
A Transport Assessment or Trave	el Plan. *	Yes N/A		
Contaminated Land Assessment	.*	Yes N/A		
Habitat Survey. *		Yes N/A		
A Processing Agreement *		Yes N/A		
Other Statements (please specify	v). (Max 500 characters)			
Declare - For Appl	ication to Planning Authority			
I, the applicant/agent certify that t	this is an application to the planning authority as described in this ormation are provided as a part of this application .	form. The accompanying		
Declaration Name:	Victor Canata			
Declaration Date:	29/01/2015			
Submission Date:	29/01/2015			
Payment Details				
Cheque: Mrs E Pow & Mr J Pow,	000044			
		Created: 29/01/2015 12:08		



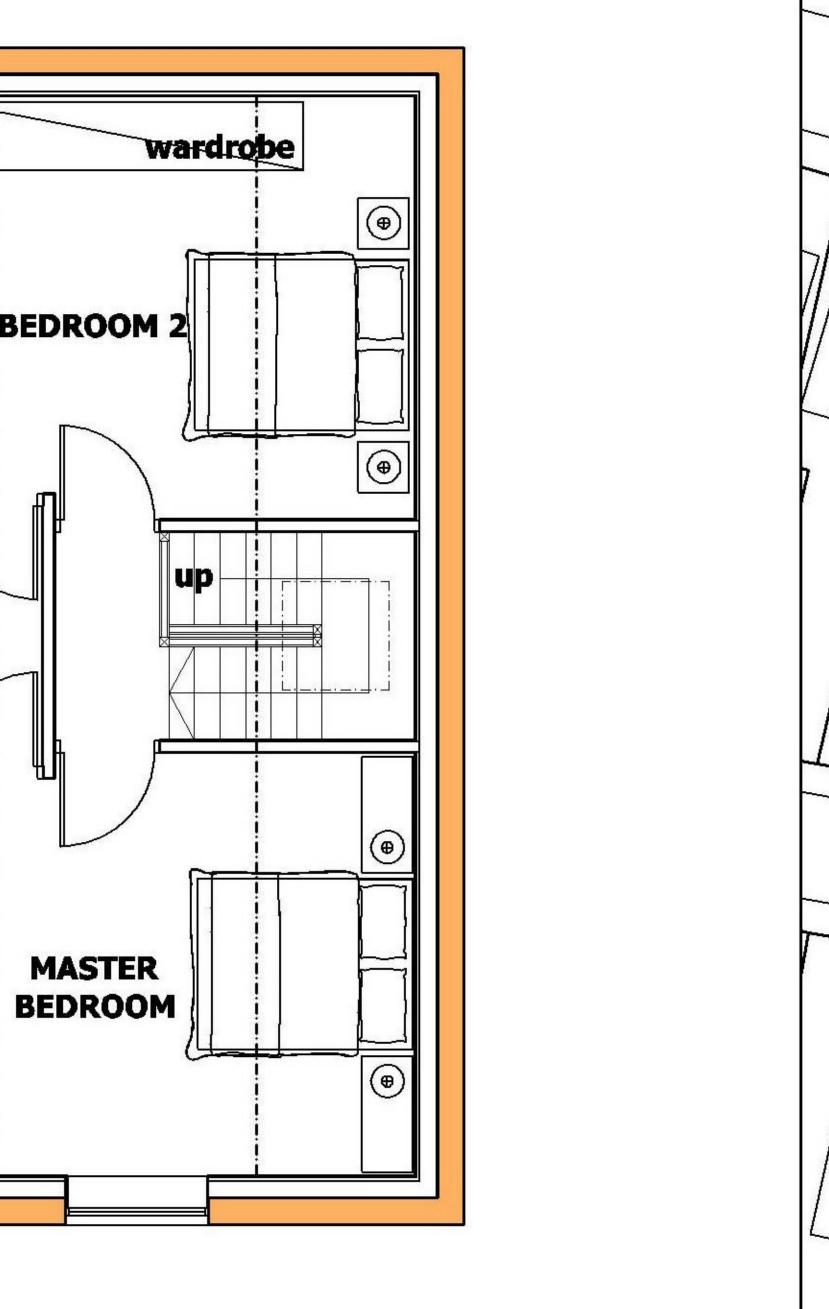


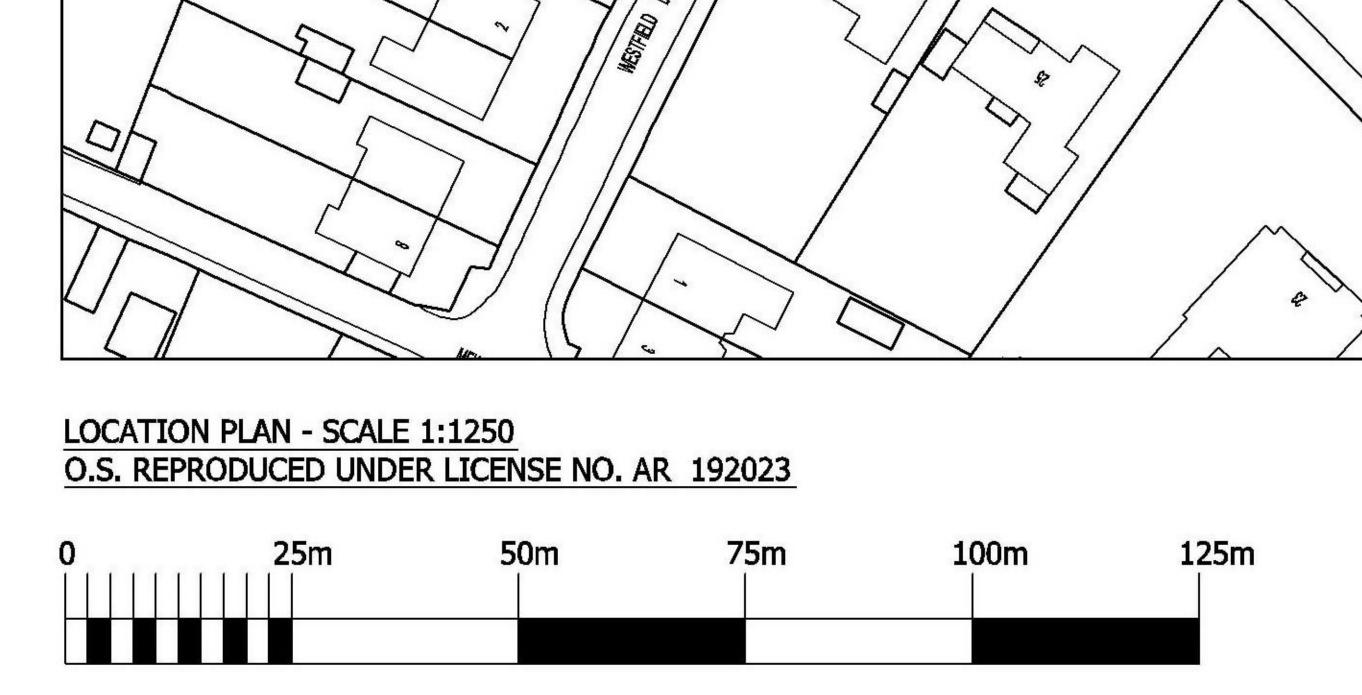


PROPOSED GROUND FLOOR PLAN

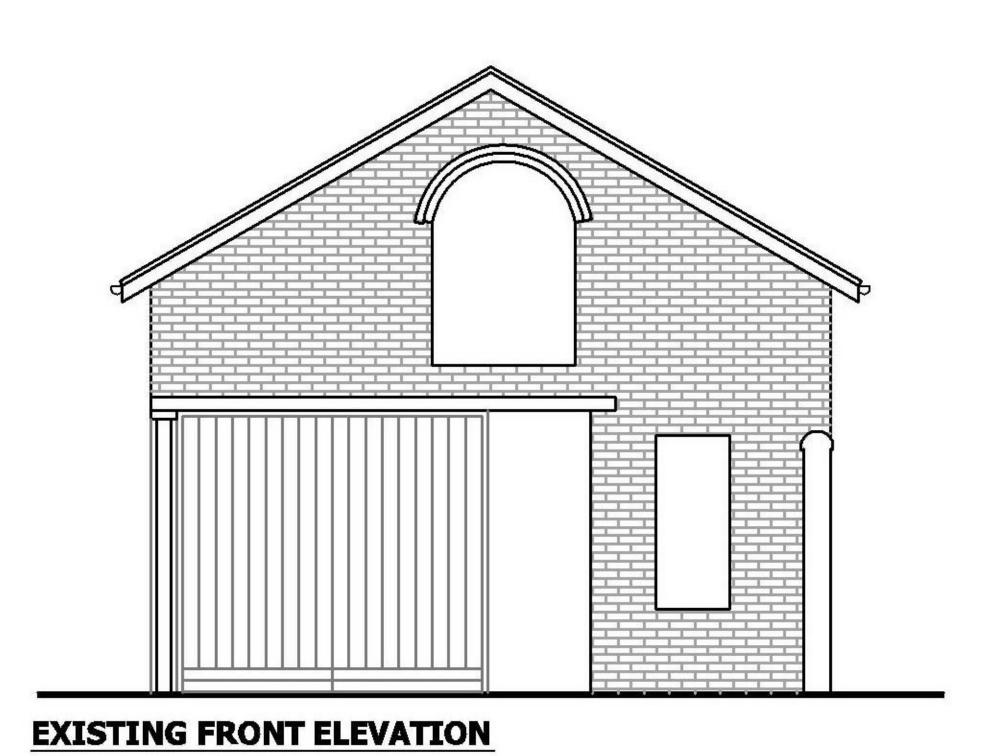


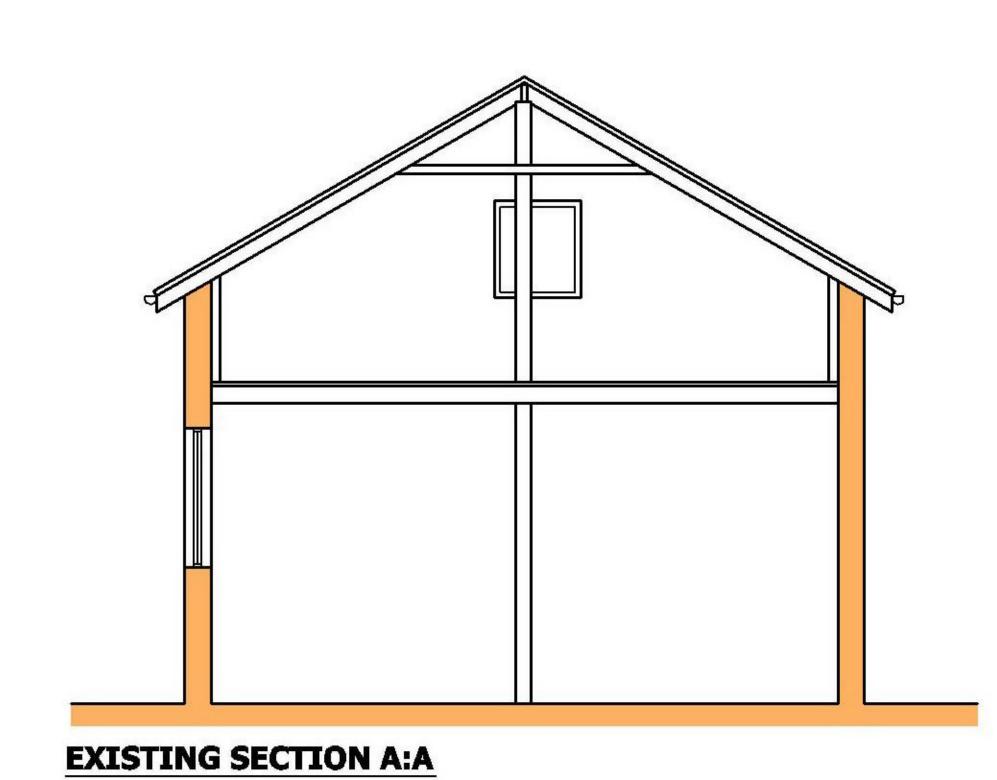




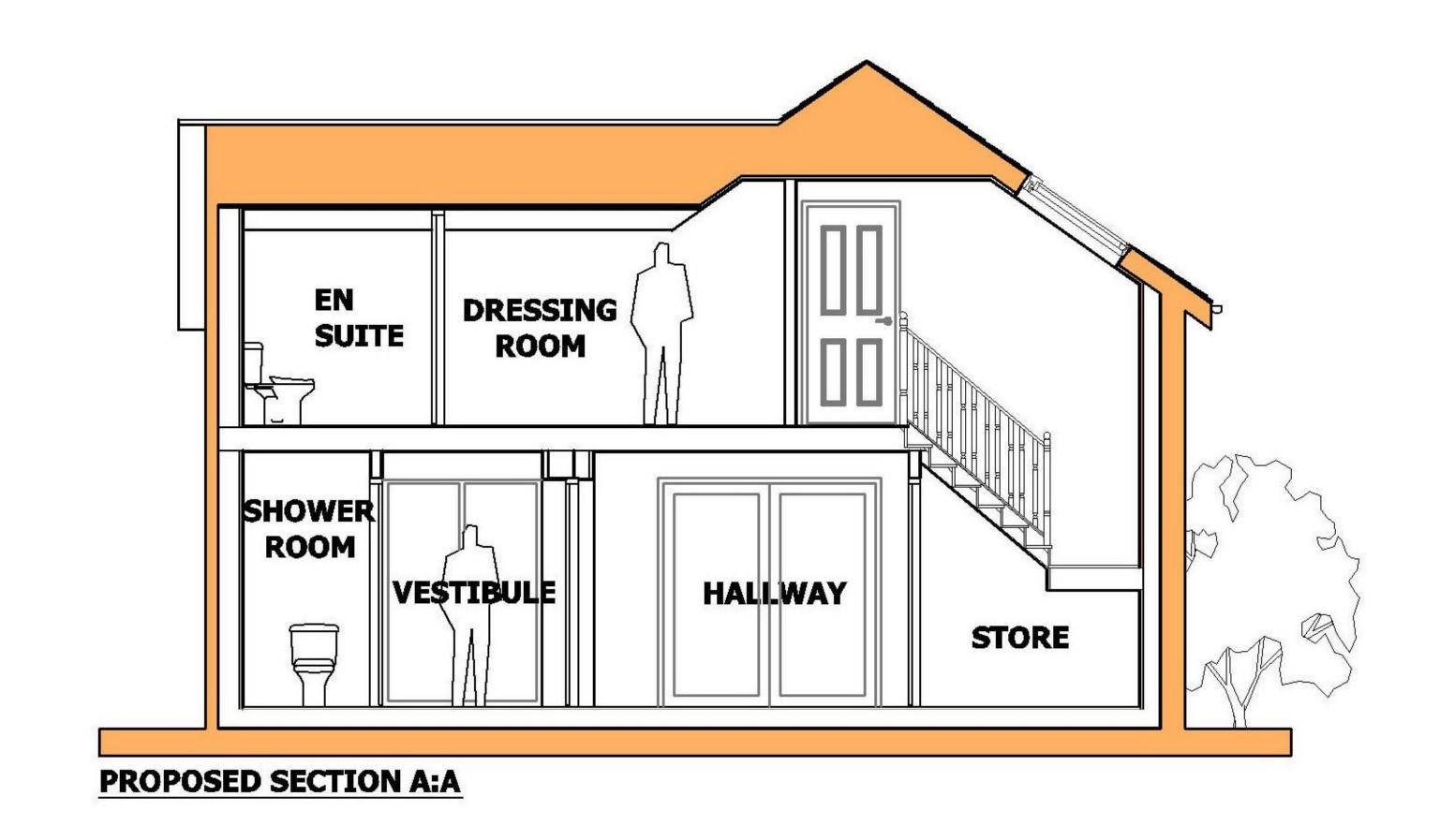


LOCATION OF PROPOSAL

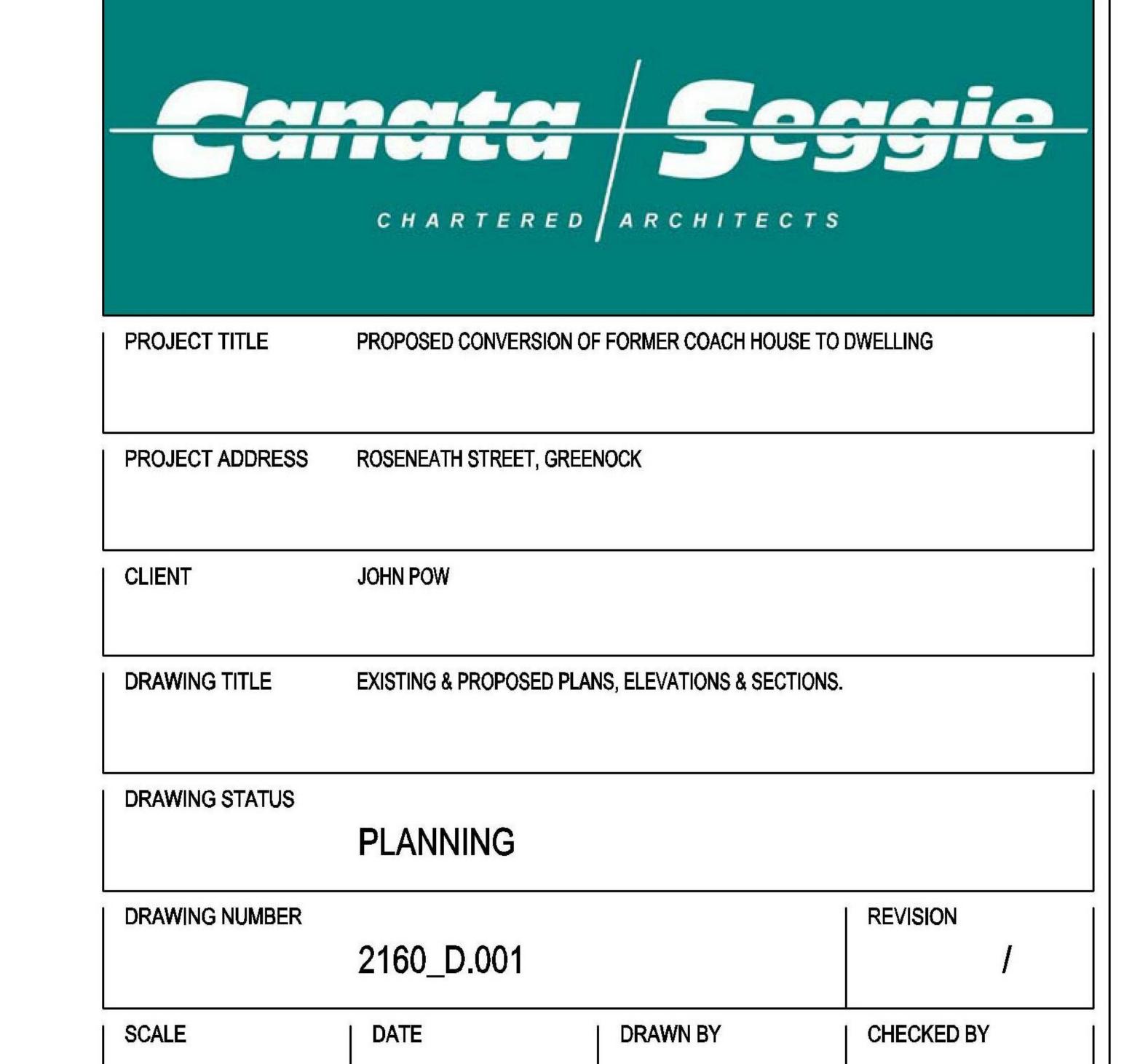




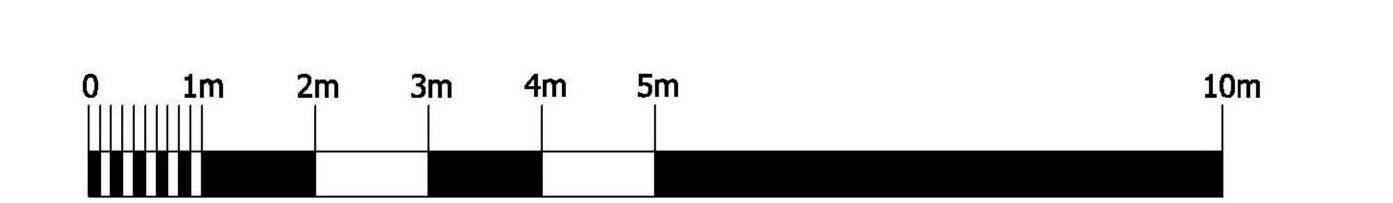














# Inverciyde

REPORT OF HANDLING

Report By: Mi

Mike Martin

Report No:

15/0024/IC

Local Application Development

Contact Officer:

01475 712412

Date:

20th March 2015

Subject:

Change of use and alterations to former coach house to form a dwelling at the rear of

45 Esplanade, Greenock.

#### SITE DESCRIPTION

The application site comprises a former coach house situated to the rear of 45 Esplanade/2 Roseneath Street, Greenock, itself a detached two storey property, and lies within the Greenock West End Conservation Area. The land associated with the coach house now comprises a separate plot described as 4 Roseneath Street and is situated at the corner of Roseneath Street and Eldon Street. It is generally rectangular in shape with a small additional area lying to the north. It is bound by a high stone wall to the east (Roseneath Street), the south (Eldon Street) and also to the west (the adjoining property). At the northern boundary, a timber fence approximately 1.20 metres in height separates the site form the rear garden of the existing house. Access to the site is from Rosneath Street. The plot extends to approximately 320 square metres.

#### **PROPOSAL**

The proposal is to change the use of the building, and carry out associated alterations, to form a dwellinghouse. The building is constructed in brick and has a pitched roof finished in roofing felt. It is formed on two levels, the upper floor being loft space and the building occupies a footprint of approximately 61 square metres. The rear elevation forms part of the boundary wall with the neighbouring property to the west. It is proposed to enlarge the building by an increase in the overall height by approximately 1 metre and by constructing a two storey extension on its south elevation, the latter providing an additional footprint of approximately 8.75 square metres. An existing outhouse which abuts the south facing boundary wall would be demolished. The resultant building will comprise a two storey dwelling and the main extent of fenestration would be on its east and south facing elevations.

#### LOCAL DEVELOPMENT PLAN POLICIES

Policy RES1 - Safeguarding the Character and Amenity of Residential Areas

The character and amenity of residential areas, identified on the Proposals Map, will be safeguarded and where practicable, enhanced. Proposals for new residential development will be assessed against and have to satisfy the following criteria:

- (a) compatibility with the character and amenity of the area;
- (b) details of proposals for landscaping;

- (c) proposals for the retention of existing landscape or townscape features of value on the site;
- (d) accordance with the Council's adopted roads guidance and Designing Streets, the Scottish Government's policy statement;
- (e) provision of adequate services; and
- (f) having regard to Supplementary Guidance on Planning Application Advice Notes.

Policy RES5 - Proposals for Changes to Properties for Residential Use

Proposals for the change of use, sub-division or conversion to properties to create new additional dwelling units, and for the alteration or extension to residential properties, will be assessed against and have to satisfy where appropriate, the following criteria:

- (a) the character and amenity of neighbouring properties;
- (b) impact on the streetscape;
- (c) impact on the character of the existing property;
- (d) accordance with the Council's adopted roads guidance; and having regard to Supplementary Guidance on Planning Application Advice Notes.

Policy HER1 - Development which Affects the Character of Conservation Areas

Development proposals which affect conservation areas will be acceptable where they are sympathetic to the character, pattern of development and appearance of the area. Such proposals will be assessed having regard to Historic Scotland's SHEP and "Managing Change in the Historic Environment" guidance note series.

Policy HER2 - Demolition in Conservation Areas

There will be a presumption against the demolition of unlisted buildings in conservation areas. Proposals will be assessed against the impact on the historical street pattern and building form. Proposals for demolition will not be considered in the absence of a planning application for a replacement development that enhances or preserves the character of the surrounding area. All such proposals will be assessed having regard to Historic Scotland's SHEP and 'Managing Change in the Historic Environment' guidance note series.

#### **CONSULTATIONS**

**Head of Environmental and Commercial Services –** no objections.

#### **PUBLICITY**

The application was advertised in the Greenock Telegraph on 6th February 2015 as a development affecting a conservation area.

#### SITE NOTICES

A site notice was posted on 6th February 2015 for development affecting a conservation area.

#### **PUBLIC PARTICIPATION**

No representations have been received.

#### **ASSESSMENT**

The material considerations in the assessment of this application are the Inverclyde Local Development Plan, the Scottish Historic Environment Policy (SHEP), Scottish Government Planning Advice Note (PAN)71 on Conservation Area Management, the impact upon the existing streetscape and wider conservation area the impact upon residential amenity and the consultation response.

The predominant building pattern within this part of the conservation area features large dwellinghouses within large plots with their main aspect to the Esplanade and their rear gardens extending to Eldon Street. Whilst there are examples of smaller scale developments at the rear of no's 39 and 40 Esplanade (146 and 148 Eldon Street) these are not wholly representative of the surrounding area and originate prior to the designation of the conservation area. The nearest comparable conversion of a former coach house occurs at the north-east corner of Eldon Street/Bentinck Street, approximately 250 metres to the east.

In terms of the Local Development Plan, proposals for the residential development within conservation areas are assessed in terms of policies RES1, RES5 and HER1. Of specific reference to the current proposal are policies RES1 (a), RES5 (a), (b) and (c) and HER1 which combine to consider the compatibility of proposed development upon the character and amenity of the area, impact upon the streetscape and the character of the property and its sympathy to the character, pattern of development and appearance of the area.

It is recognised that the Greenock West End Conservation Area is characterised by substantial villas set in large gardens and that the Scottish Government requires the historic environment to be protected and enhanced as detailed in the Scottish Historic Environment Policy (SHEP) and Scottish Government Planning Advice Note (PAN)71 As a separate plot the application site is considerably smaller than that generally prevailing in the immediate locality. However, in its current form the building is an established feature within its immediate surroundings and, in principle its use for residential purposes creates no impact in relation to the general principle of policy RES1. The current design seeks to enlarge the building and alter significantly its design and appearance, particularly when viewed from the properties on the opposite side of Eldon Street and I consider this to have a significant bearing upon the assessment of the proposal.

The character of such existing buildings is that their scale and design reflects their historical status as subordinate buildings associated with the main house and this particular building has been remained unaltered. It is considered that there is scope for adaptation of this building for residential use, but within the context of the scale and design of the present building. The creation of a two storey extension together with a general increase in height of the original structure would, I consider, change significantly its appearance and character and create a significant visual impact upon its setting within this part of the conservation area. The proposal, visually, bears no relationship to the scale of building currently on site.

Furthermore, I consider that the proposal would not enhance or preserve neither the historical building form nor the character of this part of the conservation area.

The demolition of the small outhouse would have no discernible impact upon the conservation area and, as a consequence is acceptable in terms of policy HER2. No objection has been raised within the consultation response.

In conclusion, I consider that the current proposal would be detrimental to the appearance and character of the property and therefore I consider that the proposal would impact adversely upon the character of the existing building and its setting within this part of the conservation area and therefore is unacceptable in terms of policies RES1 (a), RES5 (a), (b) and (c) and to the guidance within Historic Scotland's Scottish Historic Environment Policy (SHEP) that development should preserve or enhance the character of the conservation area.

#### RECOMMENDATION

That the application be refused

#### Reasons

 As the proposal, by virtue of scale and height, would adversely impact upon the character of the existing building and its setting within this part of the Greenock West End Conservation Area and, as such, would be contrary to Local Development Plan policies RES1 (a); RES5 (a), (b), and (c) and to the guidance contained within Historic Scotland's Scottish Historic Environment Policy (SHEP) that development should preserve or enhance the character of the conservation area.

Signed:

Case Officer: Mike Martin

Stuart Jamieson Head of Regeneration and Planning

#### **DECISION NOTICE**

Refusal of Planning Permission Issued under Delegated Powers

Inverclyde

Regeneration and Planning Municipal Buildings Clyde Square Greenock PA15 1LY

Planning Ref: 15/0024/IC

Online Ref: 000110091-001

TOWN AND COUNTRY PLANNING (SCOTLAND) ACT 1997
TOWN AND COUNTRY PLANNING (DEVELOPMENT MANAGEMENT PROCEDURE)
(SCOTLAND)REGULATIONS 2013

Mr John Pow Arklay Main Street Inverkip PA16 0AS Canata And Seggie Chartered Architects 7 Union Street GREENOCK PA16 8JH

With reference to your application dated 29th January 2015 for planning permission under the above mentioned Act and Regulation for the following development:-

Change of use and alterations to former coach house to form a dwelling at

45 Esplanade, Greenock.

**Category of Application Local Application Development** 

The INVERCLYDE COUNCIL in exercise of their powers under the abovementioned Act and Regulation hereby refuse planning permission for the said development.

The reasons for the Council's decision are:-

1. As the proposal, by virtue of scale and height, would adversely impact upon the character of the existing building and its setting within this part of the Greenock West End Conservation Area and, as such, would be contrary to Local Development Plan policies RES1 (a); RES5 (a), (b) and (c) and to the guidance contained within Historic Scotland's Scottish Historic Environment Policy (SHEP) that development should preserve or enhance the character of the conservation area.

The reason why the Council made this decision is explained in the attached Report of Handling.

Dated this 23rd day of March 2015

**Head of Regeneration and Planning** 



- If the applicant is aggrieved by the decision of the Planning Authority to refuse permission for or approval required by condition in respect of the proposed development, or to grant permission or approval subject to conditions, he may seek a review of the decision within three months beginning with the date of this notice. The request for review shall be addressed to The Head of Legal and Administration, Inverclyde Council, Municipal Buildings, Greenock, PA15 1LY.
- If permission to develop land is refused or granted subject to conditions, and the owner of the land claims that the land has become incapable of reasonably beneficial use in its existing state and cannot be rendered capable of reasonably beneficial use by the carrying out of any development which has been or would be permitted, he may serve on the planning authority a purchase notice requiring the purchase of his interest in the land in accordance with Part 5 of the Town and Country Planning (Scotland) Act 1997

#### Refused Plans: Can be viewed Online at http://planning.inverclyde.gov.uk/Online/

Drawing No:	Version:	Dated:
2160_D.001		28.01.2015

# 7. CONSULTATION RESPONSES IN RELATION TO PLANNING APPLICATION



### **Environment and Community Protection**

Memorandum Safer Communities Planning Application Consultation Response				
To: Planning Services				
For the Attention of: James McColl				
From: Environment & Public Protection Planning response date: 15.2.19				

Lead Officer: Janet Stitt		
Tel: <b>01475 714 270</b>	Email: janet.stitt@inverclyde.gov.uk	

Safer Communities Reference (optional):	
Planning Application Reference:	19/0010/IC
Planning Application Address:	6 Roseneath Street, Greenock PA16 7RZ
Planning Application Proposal:	Extension and conversion of former stables to form new dwelling.

Team	Officer	Date
Food & Health	Michael Lapsley	
Air Quality	Sharon Lindsay	11.2.19
Contaminated Land	Roslyn McIntosh	7.2.19
Public Health & Housing	Janet Stitt	31.1.19
Noise	Sharon Lindsay	11.2.19

Amend table entries as appropriate and insert date when each officer review is completed.





#### **Recommended Conditions:**

It is recommended that the undernoted conditions be placed on any consent the council may grant: Delete or amend as appropriate

#### **Food & Health**

**No Comments** 

#### Air Quality

**No Comments** 

#### **Contaminated Land**

**No Comments** 

#### **Public Health & Housing**

The applicant shall submit to the Planning Authority a detailed specification of the containers to be used to store waste materials and recyclable materials produced on the premises as well as specific details of the areas where such containers are to be located. The use of the residential accommodation shall not commence until the above details are approved in writing by the Planning Authority and the equipment and any structural changes are in place.

Reason: To protect the amenity of the immediate area, prevent the creation of nuisance due to odours, insects, rodents or birds.

2. All external lighting on the application site should comply with the Scottish Government Guidance Note "Controlling Light Pollution and Reducing Lighting Energy Consumption".

Reason: To protect the amenity of the immediate area, the creation of nuisance due to light pollution and to support the reduction of energy consumption.

#### Noise

3. The sound insulation should have regard to advice and standards contained in the current Scottish Building Regulations.

Reason: To ensure that acceptable noise and vibration levels are not exceeded.

#### **Recommended Advisory Notes**

It is strongly recommended that the undernoted Advisory Notes be placed on any consent the Council may grant:

- i. Site Drainage: Suitable and sufficient measures for the effective collection and disposal of surface water should be implemented during construction phase of the project as well as within the completed development to prevent flooding within this and nearby property.
- ii. **Rats, drains and sewers:** Prior to the construction phase it is strongly recommended that any existing, but redundant, sewer/drainage connections should be sealed to prevent rat infestation and inhibit the movement of rats within the area via the sewers/drains.
- iii. The applicant should be fully aware of the **Construction (Design & Management) Regulations 2015 (CDM 2015)** and it's implications on client duties etc.
- iv. **Design and Construction of Buildings Gulls:** It is very strongly recommended that appropriate measures be taken in the design of all buildings and their construction, to inhibit the roosting and nesting of gulls. Such measures are intended to reduce nuisance to, and intimidation of, persons living, working and visiting the development.

## 1 4 FEB 2019



To: Head of Regeneration & Planning Your Ref: 19/0010/IC

Our Ref: KM/14/04/18/0010/IC

From: Head of Roads & Transportation Contact: K McMillan

Tel:

(01475) 714841

Subject: Observations On Planning Application PA Ref: 19/0010/IC

Alterations, extension and conversion of former Dated: 30/01/2019

stables to form new dwelling Received: 30/01/2019

Site: 6 Roseneath Street, Greenock, PA16 7RZ Applicant: Mr Jim Sweeney

Type of Consent: Detailed Permission/ In Principle/ Approval of Matters/ Change of Use

#### Comments:

Detail:

1.	Parking should be prov	rided in accordance with the National Roads Development Guidelines:
		parking space
		parking spaces
		parking spaces
2.		National Roads Development Guidelines the proposed development requires a t parking spaces within the site. The applicant has demonstrated that 2 spaces
	-	
Note	s For Intimation To App	plicant
Cons	truction Consent (S21)*	Not Required For all road works
Road	Bond (S17)*	Not Required/ Required if building works are to be undertaken before roads are completed
Road	Opening Permit (S56)*	Not Required For all works in the public road
Othe		Not Required/ ***

*Relevant	Section	OT	the	Koads	(Scotland	Act	1984
					Car.		

Signed: Steven Walker, Service Manager (Roads)

3/10

Date: 6/2/19

# 8. REPRESENTATION IN RELATION TO PLANNING APPLICATION

## **Comments for Planning Application 19/0010/IC**

#### **Application Summary**

Application Number: 19/0010/IC

Address: 6 Roseneath Street Greenock PA16 7RZ

Proposal: Alterations, extension and conversion of former stables to form new dwelling

Case Officer: James McColl

#### **Customer Details**

Name: Mr vincent farrelly

Address: 46A Esplanade Greenock

#### **Comment Details**

Commenter Type: Neighbour

Stance: Customer objects to the Planning Application

Comment Reasons:

Comment:No precedent for any property along the Esplanade with a dwelling house abutting its back garden.

From rear of 46A the open outlook across existing outbuildings would be compromised by any transition to a new and expanded dwelling house.

Peaceful enjoyment of the gardens of 46A would be compromised by adjacent habitation.

9. DECISION NOTICE DATED 22 MARCH 2019 ISSUED BY HEAD OF REGENERATION & PLANNING

### **DECISION NOTICE**

Inverclyde

Refusal of Planning Permission Issued under Delegated Powers

Regeneration and Planning Municipal Buildings Clyde Square Greenock PA15 1LY

Planning Ref: 19/0010/IC

Online Ref: 100150995-001

TOWN AND COUNTRY PLANNING (SCOTLAND) ACT 1997
TOWN AND COUNTRY PLANNING (DEVELOPMENT MANAGEMENT PROCEDURE)
(SCOTLAND)REGULATIONS 2013

Mr Jim Sweeney 6 Roseneath Street GREENOCK PA16 7RZ Nicholson McShane Architects Paul McShane Ladyburn Business Centre 10 Pottery Street GREENOCK PA15 2UH

With reference to your application dated 21st January 2019 for planning permission under the above mentioned Act and Regulation for the following development:-

Alterations, extension and conversion of former stables to form new dwelling at

6 Roseneath Street, Greenock

**Category of Application Local Application Development** 

The INVERCLYDE COUNCIL in exercise of their powers under the abovementioned Act and Regulation hereby refuse planning permission for the said development.

The reasons for the Council's decision are:-

- 1. The proposal by virtue of scale, form and design would adversely impact upon the historical pattern of development and high quality traditional design which gave rise to the designation of the Greenock West End Conservation Area. As such, I consider the proposal to be contrary to adopted Plan Policies HER1, RES1 criteria (a) and (f), RES5 criteria (a), (b), (c) and (d); and proposed Plan Policies 1, 20 and 28.
- The proposal does not reflect the plot size, proportion of built ground to garden ground, distances to boundaries, established street frontage, roof design and use of materials and colours of properties within the immediate locality. The proposal therefore presents conflicts with the guidance within both adopted and proposed PAAN2s and PAAN3s.
- 3. The proposal is contrary to Historic Environment Scotland's Policy Statement as it does not seek to preserve or enhance the characteristics of the Conservation Area nor manage change to the historic environment with intelligence and understanding. Furthermore, it is not supported by the "Managing Change in the Historic Environment" guidance note on "Setting" which advises that development which does not respect the scale, design and detailing of existing buildings will not generally be supported.

The reason why the Council made this decision is explained in the attached Report of Handling.





#### Head of Regeneration and Planning

- If the applicant is aggrieved by the decision of the Planning Authority to refuse permission for or approval required by condition in respect of the proposed development, or to grant permission or approval subject to conditions, he may seek a review of the decision within three months beginning with the date of this notice. The request for review shall be addressed to The Head of Legal and Administration, Inverclyde Council, Municipal Buildings, Greenock,PA15 1LY.
- If permission to develop land is refused or granted subject to conditions, and the owner of the land claims that the land has become incapable of reasonably beneficial use in its existing state and cannot be rendered capable of reasonably beneficial use by the carrying out of any development which has been or would be permitted, he may serve on the planning authority a purchase notice requiring the purchase of his interest in the land in accordance with Part 5 of the Town and Country Planning (Scotland) Act 1997.

### Refused Plans: Can be viewed Online at http://planning.inverclyde.gov.uk/Online/

Drawing No:	Version:	Dated:
18042_LP	<u></u>	04.01.2019
18042_D_001		21.01.2019
18042_D_002	Rev B	17.12.2018
18042_D_003		21.01.2019
18042_D_004		08.01.2019
18042_D_005		08.01.2019
18042_D_006		21.01.2019

10. NOTICE OF REVIEW FORM DATED 20 JUNE 2019 WITH SUPPORTING DOCUMENTATION FROM NICHOLSON MCSHANE ARCHITECTS

## **NOTICE OF REVIEW**

UNDER SECTION 43A(8) OF THE TOWN AND COUNTRY PLANNING (SCOTLAND) ACT 1997 (AS AMENDED)IN RESPECT OF DECISIONS ON LOCAL DEVELOPMENTS

THE TOWN AND COUNTRY PLANNING (SCHEMES OF DELEGATION AND LOCAL REVIEW PROCEDURE) (SCOTLAND) REGULATIONS 2013

THE TOWN AND COUNTRY PLANNING (APPEALS) (SCOTLAND) REGULATIONS 2013

IMPORTANT: Please read and follow the guidance notes provided when completing this form. Failure to supply all the relevant information could invalidate your notice of review.

Use BLOCK CAPITALS if completing in manuscript

Applicant(s)			Agent	Agent (if any)		
Name	Mr Jim Swee	ney	Nam	е	Paul McShane	
Address	34 Glencairn Greenock PA16 0ND	Road	Addr	ess	Suite 1-01 Custom House Custom House Place Greenock	
Postcode			Posto	code	PA15 1EQ	
	elephone 1 elephone 2			act Te	elephone 1 01475 325025 elephone 2 07968803971	
E-mail*			E-ma	ail*	paul@nicholsonmcshane.co.uk	
* Do you a	gree to correspo	ondence regardin	throu	ıgh th	box to confirm all contact should be als representative: Yes No ent by e-mail?	
Planning a	uthority			Inver	clyde Council	
	·	ation reference nu	umber		010/IC	
Site addres	SS	6 Roseneath S	treet, Greenock,	PA16	6 7RZ	
Description developme	n of proposed ent	Extension, alte Greenock	erations and cor	nversi	on of stables at 6 Roseneath Street	
Date of app	olication 23/	01/19	Date of d	lecisio	on (if any) 22/03/19	

<u>Note.</u> This notice must be served on the planning authority within three months of the date of the decision notice or from the date of expiry of the period allowed for determining the application.

Nature of applicat	tion

	• •	
1. 2. 3.	Application for planning permission (including householder application)  Application for planning permission in principle  Further application (including development that has not yet commenced and where a time limit has been imposed; renewal of planning permission; and/or modification, variation or removal of a planning condition)  Application for approval of matters specified in conditions	
Rea	sons for seeking review	
1. 2.	Refusal of application by appointed officer Failure by appointed officer to determine the application within the period allowed for determination of the application	
3.	Conditions imposed on consent by appointed officer	
Rev	iew procedure	
time to d such	Local Review Body will decide on the procedure to be used to determine your review and may a during the review process require that further information or representations be made to enable etermine the review. Further information may be required by one or a combination of proced as: written submissions; the holding of one or more hearing sessions and/or inspecting the sh is the subject of the review case.	them ures,
hand	se indicate what procedure (or combination of procedures) you think is most appropriate fo dling of your review. You may tick more than one box if you wish the review to be conducted bination of procedures.	
1.	Further written submissions	
2.	One or more hearing sessions	
3.	Site inspection	$\boxtimes$
4	Assessment of review documents only, with no further procedure	
belo	bu have marked box 1 or 2, please explain here which of the matters (as set out in your state w) you believe ought to be subject of that procedure, and why you consider further submissions ring are necessary:	
Site	inspection	
In th	e event that the Local Review Body decides to inspect the review site, in your opinion:	
1.	Yes Can the site be viewed entirely from public land?	No
1. 2	Is it possible for the site to be accessed safely, and without barriers to entry?	
_	To it possible for the site to be decessed salely, and without barriers to entry:	
	nere are reasons why you think the Local Review Body would be unable to undertake companied site inspection, please explain here:	e an
Prop	perty gates are locked. Client can be contacted for access.	

#### Statement

You must state, in full, why you are seeking a review on your application. Your statement must set out all matters you consider require to be taken into account in determining your review. Note: you may not have a further opportunity to add to your statement of review at a later date. It is therefore essential that you submit with your notice of review, all necessary information and evidence that you rely on and wish the Local Review Body to consider as part of your review.

If the Local Review Body issues a notice requesting further information from any other person or body, you will have a period of 14 days in which to comment on any additional matter which has been raised by that person or body.

State here the reasons for your notice of review and all matters you wish to raise. If necessary, this can be continued or provided in full in a separate document. You may also submit additional documentation with this form.

Separate appeal statement appended to this application:
Our Client disagrees with the reason for refusal and as such we have written justification stating why we feel the proposals are appropriate to the site and locality. Comparing the application to previously approved applications, our Client feels that there has been an inconsistency in reasons for refusing this application.
Please refer appeal statement document.
Have you raised any matters which were not before the appointed officer at the time the determination on your application was made?
If yes, you should explain in the box below, why you are raising new material, why it was not raised with the appointed officer before your application was determined and why you consider it should now be considered in your review.

#### List of documents and evidence

Please provide a list of all supporting documents, materials and evidence which you wish to submit with your notice of review and intend to rely on in support of your review.

18042_D_01
18042_D_02
18042_D_03
18042_D_04
18042_D_05
18042_D_06
18042_LP
18042_3.15_LRB_Appeal Statement to LRB
Report 190010IC
Decision 190010IC

Note. The planning authority will make a copy of the notice of review, the review documents and any notice of the procedure of the review available for inspection at an office of the planning authority until such time as the review is determined. It may also be available on the planning authority website.

#### Checklist

Please mark the appropriate boxes to confirm you have provided all supporting documents and evidence relevant to your review:

Full completion of all parts of this form
Statement of your reasons for requiring a review
All documents, materials and evidence which you intend to rely on (e.g. plans and drawings or other documents) which are now the subject of this review.

Note. Where the review relates to a further application e.g. renewal of planning permission or modification, variation or removal of a planning condition or where it relates to an application for approval of matters specified in conditions, it is advisable to provide the application reference number, approved plans and decision notice from that earlier consent.

### **Declaration**

	plicant/agent [delete as appropriate] hereby serven he application as set out on this form and in the sup		
Signed		Date	20/06/19



DATE


PAPER SIZE

REVISION

CHECKED BY

A1







REVISION

DESCRIPTION

Revised as per Client meeting.

15/08/18






PROPOSED FIRST FLOOR PLAN

1:50






nicholson mcshane architects


UNIT 10, LADYBURN BUSINESS PARK, POTTERY STREET, GREENOCK, PA15 2UH

NICHOLSON McSHANE ARCHITECTS IS THE TRADING NAME OF NICHOLSON McSHANE CHARTERED ARCHITECTS LTD. COPYRIGHT RESERVED


e info@nicholsonmcshane.co.uk t 01475 325025 w nicholsonmcshane.co.uk




EXISTING EAST ELEVATION 1:50




EXISTING EAST SECTION 1:50



EXISTING NORTH ELEVATION 1:50



EXISTING SOUTH ELEVATION 1:50







Model South Elevation looking onto Boundary Wall



Model East Aerial View Towards Entrance





Model View Looking Towards Road



Model North Aerial View



Model South Aerial View

REVISION	DESCRIPTION	DATE
-	-	-
-		



UNIT 10, LADYBURN BUSINESS PARK, POTTERY STREET, GREENOCK, PA15 2UH

e info@nicholsonmcshane.co.uk t 01475 325025 w nicholsonmcshane.co.uk

CLIENT

Mr Sweeney

PROJECT TITLE

Proposed Conversion of Former Stables to Dwelling

PROJECT ADDRESS

6 Roseneath Street, Greenock, PA16 7RZ

DRAWING TITLE Model Views

DRAWING STATUS PLANNING

DRAWING NUMBER REVISION

18042\_D\_005

DRAWN BY 08/01/19 PMcS






PAPER SIZE

CHECKED BY



REVISION	DESCRIPTION	DATE
-	-	-
-		





Site Application Boundary

o 5n		25m		100m
1m	10m	5	om	

CLIENT Mr J Sweeney			PROJECT Pro		terations &	New Dwe	lling
PROJECT ADDRESS  No. 6 Roseneath Street, Greenock, PA16 7RZ			DRAWING Loc	TITLE ation Plai	n		
DRAWING STATUS PLANNING	PAPER SIZE  A4	DRAWING NUMBER 18042_LP	REVISION -	SCALE 1:1250	DATE 04/01/19	DRAWN BY PMcS	CHCK'D BY -



nicholson mcshane architects UNIT 10, LADYBURN BUSINESS PARK, POTTERY STREET, GREENOCK, PA15 2UH

- e info@nicholsonmcshane.co.uk
- t 01475 325025
- w nicholsonmcshane.co.uk





NICHOLSON McSHANE ARCHITECTS IS THE TRADING NAME OF NICHOLSON McSHANE CHARTERED ARCHITECTS LTD. COPYRIGHT RESERVED

14<sup>th</sup> June 2019

Ref. 18042/3.15/LRB

Planning Application Reference: 19/0010/IC

### **Statement to the Local Review Body**



### 1.0 Introduction:

Our Client, Mr Sweeney, is the current owner of No. 6 Roseneath Street and intends to renovate, enhance and extend the existing coach house to form a 3 bed dwelling. Mr Sweeney purchased the site recognising the two previous consents for similar developments and an opportunity; create a one-off bespoke contemporary dwelling sympathetic to the area, enhance and maximise the site potential, raise the value of the ground and create a place in which he personally intends to live. The intention is to create an open landscaped forecourt intended for flexible amenity and function. Our Client intends to preserve the form of the existing coach house, incorporating this into a modern dwelling.

The previous consents on this site for similar developments for full (detailed) planning permission are as follows:

1. Application reference: 15/0024/IC - Change of use and alterations to former coach house to form a dwelling at 45 Esplanade, Greenock

Case Officer: Mike Martin Applicant: Mr John Pow

Architect: Canata & Seggie Chartered Architects

Dates: Originally refused on 23<sup>rd</sup> March 2015 and subsequently approved on 27<sup>th</sup> August 2015 by the ILRB.

**Comments:** The previous approval allowed for the existing roof to be modified / raised by 1m in height.

2. Application reference: 16/0102/IC - Conversion of stables to a two bedroom one and a half storey house

Case Officer: Guy Phillips Applicant: Mrs Jenny Phillips Architect: Karen Moir Architects

**Dates:** Approved by delegate powers on 24<sup>th</sup> June 2016 **Comments:** Standard materials and parking conditions.

The site is bounded on all four sides by a series of original stone walls, varying in height from 1-3 metres. The walls create a private enclosure around the site. The roof of the existing coach house is the only visible aspect of the dwelling when viewed from Eldon Street. The coach house is slightly more visible from Roseneath Street. Refer photographs below:





The coach house was used formerly for storage and is now (in recent times), similar to the surrounding grounds and outhouse buildings, dilapidated and in need of essential repair works, mainly due to the lack of use, lack of maintenance and essentially because previous owners have not implemented any of the previous consents. The repairs required are symptomatic of properties of this age that have not been used or cared for. There are many examples of properties that have been successfully developed within the West End Conservation area of Greenock and a variety of building types and styles including single storey bungalows, single storey retail units, a three storey tenemental property and two-storey developer housing with a red facing brick finish. It is this variety that gives Eldon Street its unique character and sense of place, and this has been supported by the planning authority by way of consents for a variety of developments over the years



**Existing coach house** 

Gap between pavilion and coach house

### 2.0 Application 19/0010/IC Refusal

The Planning case officer contacted Nicholson McShane Architects on 19<sup>th</sup> March to confirm proposed materials having visited the site on the 18<sup>th</sup> March. **This application was refused under delegated powers on 22<sup>nd</sup> March 2019 for the following reasons:** 

- 2.1 "The proposal by virtue of scale, form and design would adversely impact upon the historical pattern of development and high quality traditional design which gave rise to the designation of the Greenock West End Conservation Area. As such I consider the proposal to be contrary to adopted Plan Policies HER1, RES1 criteria (a) and (f), RES5 criteria (a), (b), (c) and (d); and Proposed Plan Policies 1, 20 and 28."
- **2.2** "The proposal does not reflect the plot size, proportion of built ground to garden ground, distances to boundaries, established street frontage, roof design, and use of materials and colours of properties within the immediate locality. The proposal therefore presents conflicts with the guidance within both the adopted and proposed PAAN2s and PAAN3s."
- 2.3 "The proposal is contrary to Historic Environment Scotland's Policy Statement as it does not seek to preserve or enhance the characteristics of the Conservation Area nor manage changes to the historic environment with intelligence and understanding. Furthermore, it is not supported by the "Managing Change in the Historic Environment" guidance on "Setting" which advises that development which does not respect the scale and detailing of existing building will not generally be supported."

### Notable comments of the report of handling (our comments in red):

- 2.4 The planners have reviewed the ridge height of the existing building and have assumed that it being raised by 1m in height. Our proposal seeks to raise the existing ridge by approximately 350mm, not 1m.
- 2.5 The report of handling notes that the area of the "dwellinghouse will cover approximately 195 square metres and "the previously approved development covered approximately 61square metres." our comments below under 3.0.

#### Consultations involved:

- **2.6** Environmental Health "No Objections" were received.
- **2.7** Roads and Transportation "A minimum of 2 off street parking spaces" are required. "2 spaces will be provided."

#### **Public Participation:**

- 2.8 "There is no dwelling house along the Esplanade with a dwellinghouse abutting its back garden." This is symptomatic of the site. Previous proposals incorporate the existing coach house which already abuts the wall this is not a new concept.
- 2.9 "The open outlook from the rear of neighbouring properties will be compromised by the new and expanded dwellinghouse." The site does not impact on any neighbouring property. The new extension is secluded from other properties by the boundary wall and coach house.
- 2.10 "The peacefulness of neighbouring properties rear gardens will be disrupted by the adjacent habitation." This is simply untrue.

#### **Extracts from the Assessment:**

**2.11** ... "the Greenock West End is characterised by substantial villas set in large gardens. The predominant building pattern within this part of the Conservation Area features large dwellinghouses within large plots with their main aspect to the Esplanade and their rear gardens extending to Eldon Street." As already stated, this site is unique. The configuration and layout is a response to the site.

### 3.0 Analysis and Response to Refusal and Report of Handling:

There are a number of fundamental inaccuracies in the report of handling, as follows:

- 1. The complete site area is 309.6 sqm and when measured to the external wall, the proposed ground floor in fact occupies 149.7 sqm, which is 48% of the site.
- 2. The previous approved proposal (15/0024/IC) had an area of 71.8 sqm and not 61 sqm as per the report of handling.
- 3. We are raising the ridge by 314mm (or 12 inches) and not as suggested (1metre).

### Taking points 2.1 -2.3 above, these relate sequentially to the following points, 3.1 – 3.3 (our comments in blue):

**3.1** Our Client strongly believes that this site is unique and should be considered on it's own merits. We recognise that the site is not typical of the West End, lacking a large garden plot, but there are many examples of smaller dwellings / extensions within the Conservation area Accessed off Eldon Street with reduced or limited garden space (**Appendix B**). The dwelling design considers the site in terms of the existing characteristics; prime aspect, potential for quality external spaces and creating a building that will undoubtedly enhance and preserve the existing coach house. The existing coach house and other buildings on site already abut the existing boundary wall and this is an inherent characteristic that has existed since the construction of the original stable buildings in the 1800s. The form of forecourt is therefore an entity/characteristic of the site. The form, scale and inclusion of this forecourt as part of the proposals is a response to the site.

Any new dwellinghouse, including scale form and design must also be considered in terms of value and financial investment. Our Client has looked into the current market and has established that the scale of the proposed dwelling is necessary.

The previous application **15/0024/IC** indicated a substantial change to the existing material palette from the original brick facing – rendered walls were proposed, to include the existing coach house. The form of the previously approved application, designed to be held off boundary walls, created a series of open spaces to the back of the site of little quality, in terms of function, light and desirability to be used. This development addresses and improves on this arrangement, focusing on a single quality space, and providing a 'Mews' feel.

Policy HER1 – "Development which affects the Character of Conservation Areas" is assessed with regard to "SHEP" and "Managing Change within the Historic Environment" guidance note series. This encompasses policies HEP2, HEP3 and HEP4, which states:

- Some change is inevitable
- Change can be necessary for places to thrive.
- Caring for the historic environment benefits everyone, now and in the future.
- Good decisions take a long-term view.
- Good decisions reflect an understanding of the wider environment.
- Good decisions are well-informed, transparent, robust, consistent and proportionate.
- Good decisions make sure that nothing is lost without considering its value first and exploring options for avoiding its loss.
- To manage the historic environment in a sustainable way, its cultural significance and the cultural significance of elements within it have to be understood.

Our Client believes that the design positively encompasses and respects all of the above. The "cultural significance" of the site and existing building are preserved in a physical sense; existing form of coach house is still visible (roof, windows and large beamed opening), existing brick retained and remediated. The existing site walls and forecourt will be repaired and enhanced as part of this proposal. The modern aspects of the design (mono pitched extension) are not visible from Eldon Street, due to the height of the boundary wall, but the material palette has been chosen carefully to enrich the existing site / building. The design is therefore very discreet and does not adversely impact the wider locality. Examples of similar developments are shown in **Appendix B**.

### **RES1 - Safeguarding the Character and Amenity of Residential Areas**

- (a) compatibility with the character and amenity of the area.
- (f) having regard to Supplementary Guidance on Planning Application Advice Notes.

As previously stated above, Our Client believes that the design is fully compatible with RES1 (a) and (f) – extract below, through preserving the existing built form of existing boundary walls, forecourt and an emphasis on the coach house, which is being preserved and enhanced.

#### Supplementary Guidance on Planning Application Advice Notes, PAAN2 states:

"There is a constant demand to erect single houses, often within the grounds of large private gardens and occasionally on small derelict or undeveloped areas of ground. These developments are often beneficial, providing additional housing in sustainable locations and removing derelict and untidy sites from the streetscene."

No 6 Roseneath Street as existing is precisely this – a sustainable (and desirable) location with a derelict building and an untidy site. Our Client proposes to make a conscientious and genuine investment to ensure that this is a well developed proposal.

#### PAAN2 also states:

"Infill plots will be considered with reference to the following:

- The plot size should reflect those in the immediate locality.
- The proportion of the built ground to garden ground should reflect that in the immediate locality.
- The distance of the building to garden boundaries should reflect that in the immediate locality.
- The established street front building line should be followed.
- The proposed building height, roof design, use of materials and colours should reflect those in the immediate locality."

Previous consents have already confirmed that the plot size is acceptable. The proportion of the built ground arguably is an improvement on some of the gardens locally, specifically along Eldon Street. Distance to boundaries – the site is not a typical plot and the precedent of building against the boundary wall has already been set with other situations within the locality. The street front building line is not typical. The existing wall screens most built structures within the plot and is therefore not visible. The proposed building height roof design and palette of materials is respectful of the locality. The coach house remains the dominant building in terms of height and is encompassed within the proposals.

### Policy RES5 - Proposals for Changes to Properties for Residential Use

Proposals for the change of use, sub-division or conversion to properties to create new additional dwelling units, and for the alteration or extension to residential properties, will be assessed against and have to satisfy where appropriate, the following criteria:

- (a) the character and amenity of neighbouring properties;
- (b) impact on the streetscape;
- (c) impact on the character of the existing property; and
- (d) accordance with the Council's adopted roads guidance; and having regard to Supplementary Guidance on Planning Application Advice Notes.

The acceptability of change of use has been established and accepted (as per previous consents). There are many examples of modern extensions within the locality. The character of the existing building is not similar to surrounding buildings, nor is it's existing use. The proposals aim to preserve the material palette of the external building fabric and enhance aspects of the building that have Architectural or historic interest, i.e. windows, roof form, and large barn door opening. The impact on the streetscape is negligible, with only the dormer configuration being the new visible aspect of the

proposals. In order to be financially feasible, the dwelling footprint calls for an enlarged ground floor area. Our Client believes that the design is fully cognisant of policy RES5 in this respect.

Our Client believes that Proposed Plan Policy 1 of the Proposed Development Plan 2018 is satisfied as follows;

Under "Successful Places," the Proposals are:

- "Distinctive": and "contribute positively to historic buildings and places." The Proposals "make the most of important views," bearing in mind that the site is bounded by high stone walls. The important view is to the large courtyard area this is embraced. The proposals "retain locally distinct built or natural features," by utilising the coach house and respecting the existing form of the boundary wall which forms the street frontage.
- "Adaptable": the proposals "ensure buildings and spaces can be adapted for a range of uses." By way of preserving the large forecourt, this offers a very usable large area of amenity space and a sense of arrival. The proposals "avoid creating buildings or spaces that will become neglected or obsolete."

Our proposal will also address the following:

- "Resource Efficient" "sunlight", "shelter" and "making use of existing building and previously developed land" are all aspects addressed by this proposal.
- "Easy to Move around" (which specifically refers to transport links and pedestrian access routes).
- "Safe and Pleasant" this will be satisfied, but this also refers to location and characteristics of the wider locality.
- "Welcoming": Our Client believes that the design creates a very strong "sense of arrival."

#### **POLICY 20 - RESIDENTIAL AREAS**

"Proposals for development within residential areas will be assessed with regard to their impact on the amenity, character and appearance of the area. Where relevant, assessment will include reference to the Council's Planning Application Advice Notes Supplementary Guidance."

The impact on the amenity within the wider local is negligible, due to the height of the existing boundary walls. The proposed extension are barely visible from Roseneath Street and are completely secluded from Eldon Street. The character and appearance of the existing coach house is maintained and the extension is a modern "add-on" which makes a distinction between history and contemporary.

### Managing Change in the Historic Environment, October 2010 states:

"Assertive contrast - 3.8 Assertive contrast means affirmation of the new as a more or less equal partner to the old. New and old combined should be of greater lasting value than either on its own. This demands higher-quality new work than would often be found in an isolated new building. The presence of the existing building 'raises the game' for the new build."

Our intention is not to replicate, but rather to create a modern contrasting extension of interest and that respects the existing historic value of the coach house.

#### **POLICY 28 - CONSERVATION AREAS**

"Proposals for development, including demolition, within, or affecting the setting of a conservation area are to preserve or enhance the character and appearance of the area. In assessing such proposals regard will be had to any relevant Conservation Area Appraisals or other information relating to the historic or architectural value of the conservation area."

Although we feel that the proposals are designed with care and respect the Conservation are and historical value (preservation of existing coach house), they unfortunately are not visually present to the general public, due to the secluded site boundary walls. The proposals are visible from surrounding properties of a higher density, i.e. from neighbouring properties at 1<sup>st</sup> or 2<sup>nd</sup> floor levels and overlooking the site.

**3.2** We have made our response above with regard to PAAN2.

Planning Application Advice Note (PAAN) No. 3 PRIVATE and PUBLIC OPEN SPACE PROVISION in NEW RESIDENTIAL DEVELOPMENT states:

"Open space provides two important functions; it contributes to "Placemaking", providing space around and setting for buildings helping to establish the impression of an area, and it can be used to provide areas for outdoor leisure. This Advice Note provides guidance on the required levels of public open space and private garden ground that should be included in new residential developments."

The site is not typical of residential properties, either historic or new due to the inherent site restrictions. Both of the previously approved applications have obviously been assessed with respect to PAAN 3. As with this proposal, these proposals also do not meet the criteria for 9m rear gardens, 6m front gardens or 2m from side boundaries. However the proposals are in excess of 20m to the forecourt and have an element of amenity space to the North, indicated as a drying space. The proposals focus on the provision of a large quality private flexible amenity space, which draws focus to the Architectural quality of the main façade and providing a quality contribution to "placemaking."

3.3 Our Client completely disagrees that the "proposals are contrary to Historic Environment Scotland's Policy Statement as it does not seek to preserve or enhance the characteristics of the Conservation Area nor manage changes to the historic environment with intelligence and

understanding." Nicholson McShane Architects Confirmed with Inverciyde Planning Department that Historic Environment Scotland have not been consulted as part of this planning application. The proposals have been designed "with intelligence and understanding." For example, the material palette is a modern representation of traditional materials; standing seam roof polyester powder coated rood coverings (proposed) are found within the Historic Environment. This is a quality Architectural proposal that enhances the existing building and provides comfortable modern living. It is also an opportunity to create an imaginative space, harnessing the best aspect available, in terms of light and amenity.

#### **Comparable Developments**


The Greenock West End Conservation Area accommodates many examples of similar developments (with comparable concepts) which contribute positively to their environment. **Refer to Appendix B for details**.

#### **Summary**

Despite the acceptance of the principal of conversion to a residential use, the planning officials are of the opinion that our proposals are unsympathetic in terms of residential policy. The proposal is a bold statement, but has been developed to enhance and improve the site, the value of the grounds and an adaptable dwelling for modern living, whilst retaining a visual modesty in the streetscape totally in keeping with the local pattern of development. We believe that this proposal is worthy of the support of the elected members.

Appendix B.

Limited Amenity Garden Space and Similar Developments in Greenock West End Conservation Area.











Appendix C – Modern Consented Developments within the Conservation, arguably contrary to adopted Plan Policies HER1, RES1, PAAN2, PAAN3 and Proposed Plan Policies 1, 20 and 28







Address: 50A Esplanade Application: 16/0039/IC Granted: Delegated 08/04/16



### REPORT OF HANDLING

Report By:

**Carrie Main** 

**Report No:** 

19/0010/IC

Local Application Development

Contact

Officer:

01475 712462

Date:

22 March 2019

Subject:

Alterations, extension and conversion of former stables to form new dwelling at

6 Roseneath Street, Greenock

### SITE DESCRIPTION

The application site comprises a former stables/outbuildings situated to the rear of 45 Esplanade/2 and 4 Roseneath Street, at the corner of Roseneath Street and Eldon Street, within the Greenock West End Conservation Area. The site forms a separate plot, described as 6 Roseneath Street. It covers approximately 309 square metres, with its own access taken from the western side of Roseneath Street. The site is generally rectangular in shape with a small projection to the north, which forms a garden area. It is bound by an approximately 2.5 metre high stone wall to the east (Roseneath Street), the south (Eldon Street) and also to the west (the adjoining property). At the northern boundary, an approximately 1.2 metre high timber fence separates the site from the rear garden of the existing house.

Three outbuildings and a shed exist to the western side of the site, covering a total of approximately 86.8 square metres. They comprise of a large brick-built, pitched roof, two-storey outbuilding which is located to the north-western side of the site and adjoins the western boundary wall. The two remaining outbuildings and shed are smaller, single storey, flat roof buildings, which are connected and exist to the south-western side of the site. The remainder of the site forms a cobbled courtyard area.

## **PROPOSAL**

Planning permission was conditionally granted in January 2015 (application reference 15/0024/IC) by the Local Review Body for the change of use and alterations of the former coach house to form a dwelling.

Planning permission is sought to extend and alter the former stables/outbuildings for conversion into a new dwellinghouse. This involves the amalgamation and extension of the outbuildings to enable the dwelling to occupy the western area of the site. The current proposal presents a dwelling of a larger scale and form, location and design. The new dwellinghouse will cover approximately 195 square metres (the previously approved development covered approximately 61 square metres). The two storey element of the large outbuilding will be retained and enlarged by increasing its height by approximately 1 metre. A two-storey extension will be erected to the northern side elevation, which will project by 3 metres, be to a width of 3.4 metres, and extend to a height of 5 metres. A new dormer will project by 3.7 metres from the southern side elevation to a width of 9.2 metres across the upper level southern elevation of the house. A single storey element will be built to the front (eastern) elevation, which will project approximately 4.2 metres from the

front wall, be to a width of 7.7 metres and will extend to a height of 4.2 metres. Three rooflights will be incorporated within the roof of the single storey extension.

The overall design of the house is of a contemporary style incorporating key fenestration to the eastern elevation and a mono-pitched roof over the single storey extension. The external materials comprise of predominately facing brick with sections of timber cladding. The roof over the main two storey element of the building will be covered in slate. The roof over the single storey extension, dormer and the finishing of the dormer cheeks will be covered in metal standing seem. The proposed plan assigns two parking spaces to the south-eastern side of the site.

## **DEVELOPMENT PLAN POLICIES**

# Policy RES1 - Safeguarding the Character and Amenity of Residential Areas

The character and amenity of residential areas, identified on the Proposals Map, will be safeguarded and where practicable, enhanced. Proposals for new residential development will be assessed against and have to satisfy the following criteria:

- (a) compatibility with the character and amenity of the area;
- (b) details of proposals for landscaping;
- (c) proposals for the retention of existing landscape or townscape features of value on the site;
- (d) accordance with the Council's adopted roads guidance and Designing Streets, the Scottish Government's policy statement;
- (e) provision of adequate services; and
- (f) having regard to Supplementary Guidance on Planning Application Advice Notes.

# Policy RES5 - Proposals for Changes to Properties for Residential Use

Proposals for the change of use, sub-division or conversion to properties to create new additional dwelling units, and for the alteration or extension to residential properties, will be assessed against and have to satisfy where appropriate, the following criteria:

- (a) the character and amenity of neighbouring properties;
- (b) impact on the streetscape;
- (c) impact on the character of the existing property;
- (d) accordance with the Council's adopted roads guidance; and having regard to Supplementary Guidance on Planning Application Advice Notes.

### Policy HER1 - Development which Affects the Character of Conservation Areas

Development proposals which affect conservation areas will be acceptable where they are sympathetic to the character, pattern of development and appearance of the area. Such proposals will be assessed having regard to Historic Scotland's SHEP and "Managing Change in the Historic Environment" guidance note series.

Planning Application Advice Note (PAAN) 2 on "Single Plot Residential Development" applies.

Planning Application Advice Note (PAAN) 3 on "Private and Public Open Space Provision in New Residential Development" applies.

### PROPOSED DEVELOPMENT PLAN POLICIES

# Policy 1 - Creating Successful Places

Inverclyde Council requires all development to have regard to the six qualities of successful places. In preparing development proposals, consideration must be given to the factors set out in Figure 3.

Where relevant, applications will also be assessed against the Planning Application Advice Notes Supplementary Guidance.

# Policy 20 - Residential Areas

Proposals for development within residential areas will be assessed with regard to their impact on the amenity, character and appearance of the area. Where relevant, assessment will include reference to the Council's Planning Application Advice Notes Supplementary Guidance.

# Policy 28 - Conservation Areas

Proposals for development, including demolition within or affecting the setting of a conservation area, are to preserve or enhance the character and appearance of the area. In assessing such proposals regard will be had to any relevant Conservation Area Appraisals or other information relating to the historic or architectural value of the conservation area.

Planning Application Advice Note (PAAN) 2 on "Single Plot Residential Development" applies.

Planning Application Advice Note (PAAN) 3 on "Private and Public Open Space Provision in New Residential Development" applies.

### CONSULTATIONS

Head of Environmental and Public Protection (Environmental Health) – No objections. However, advisory notes are suggested in respect of bin containers, external lighting, sound insulation, site drainage, rats, drains, sewers, construction practices and gull control.

**Head of Service – Roads and Transportation**– In accordance with the National Roads Development Guidelines the proposed development requires a minimum of 2 off-street parking spaces within the site. The applicant has demonstrated 2 spaces will be provided.

### **PUBLICITY**

The application was advertised in the Greenock Telegraph on 1st February 2019 as a development affecting a conservation area.

## SITE NOTICES

A site notice was posted on 1st February 2019 for development affecting a conservation area.

### **PUBLIC PARTICIPATION**

The application was the subject of neighbour notification. One representation was received objecting to the proposal. The concerns raised within the representation received are summarised as follows:

- 1. There is no precedent for any property along the Esplanade with a dwellinghouse abutting its back garden.
- The open outlook from the rear of neighbouring properties will be compromised by the new and expanded dwellinghouse.
- 3. The peacefulness of neighbouring properties rear gardens will be disrupted by the adjacent habitation.

These comments will be addressed within the assessment of the application.

### **ASSESSMENT**

The material considerations in the assessment of this application are the adopted and proposed Inverclyde Local Development Plans, both adopted and proposed Planning Application Advice Notes (PAANs) 2 on "Single Plot Residential Development" and PAANs 3 on "Private and Public Open Space Provision in New Residential Development", the impact on the special character of the Greenock West End Conservation Area with regard to Historic Environment Scotland's (HES) Policy Statement (which supersedes the SHEP) and the "Managing Change in the Historic Environment" guidance note series, the impact on residential amenity, the consultation responses and representation received.

The site is located within an established residential area and within the Greenock West End Conservation Area where Policies RES1 and HER1 of the adopted Plan and Policies 20 and 28 of the proposed Plan apply. Policies RES1 and 20 aim to safeguard the character and amenity of residential areas whilst Policies HER1 and 28 advise on the proposals preserving and enhancing the Conservation Area with regard to Historic Environment Scotland's policy and guidance. The HES guidance note of most relevance to the assessment of this application will be the note on "Setting" which advises that a physical change in the Conservation Area does not necessarily need to replicate its surroundings, however development which does not respect the scale, design and detailing of existing buildings will not generally be supported. Policy RES5 sets out criteria to guide conversion of properties to create a new additional dwelling unit. Policy 1 of the proposed Plan requires development to have regard to the six qualities of successful places, taking account of the factors set out in Figure 3. In this case, the relevant factors are those relating to distinctiveness in terms of reflecting urban form and contributing positively to historic buildings and places. Both adopted and proposed PAAN2s and PAAN3s provide specific guidance on single plot residential development and advise that new residential properties should reflect the established density and pattern of development in respect of plot sizes, proportions of built ground to garden ground, distance to boundaries, the established street frontage, building height, roof design, use of materials and colours.

It is recognised that the Greenock West End Conservation Area is characterised by substantial villas set in large gardens. The predominant building pattern within this part of the Conservation Area features large dwellinghouses within large plots with their main aspect to the Esplanade and their rear gardens extending to Eldon Street. The outbuildings' position, scale and design reflect their historical status as subordinate buildings associated with the main house, which has remained unaltered. In their current form, the buildings form an established feature within their immediate surroundings. As a separate plot, the application site is smaller than that generally prevailing in the immediate locality and furthermore, the proposal seeks to significantly enlarge and alter the existing built form. I consider this to have a significant bearing upon the assessment of this proposal.

The proposed form of the dwelling presents an approximately 108.2 square metre expansion of the existing built form, occupying approximately 50% of the site. I acknowledge that planning permission has been granted for alterations and extension of the outbuildings to form a dwelling which covers approximately 61 square metres, occupying approximately 21% of the site. This proposal therefore presents a significant size increase. The creation of a two storey extension, single storey extension, large dormer and increase in height of the existing building significantly alters the appearance of the existing built form and bears no relationship to the scale of the built form currently on site. This will be particularly evident when viewed from the properties on the opposite side of Eldon Street. The dwelling will also create an unprecedented frontage onto Roseneath Street. As a result of these factors, I consider the development to threaten the uniform, historical pattern and density of development which defines the special characteristics of this part of the Conservation Area. Ultimately, it does not reflect the plot size, proportion of built ground to garden ground, distance to boundaries and the established street frontage. Overdevelopment will also be resultant as there is lack of garden ground associated with the new dwelling to ensure acceptable amenity for its residents.

In considering design, whilst the retention and conversion of large outbuilding is welcomed, the proposed alterations offer little consistency with the traditional built form of the buildings within this area, which also defines the special characteristics of the Conservation Area. It instead incorporates modern materials, and in the case of the single storey extension, modern roof design, which is not considered to reflect the local architecture, nor preserve or enhance the special historic characteristics of the area.

Criterion (d) of Policies RES1 and RES5 require assessment against the Council's Roads Development Guide. The Head of Service – Roads and Transportation has confirmed that the parking provision within the site is suitable.

Turning to the representation received but not yet addressed within my assessment, the comment regarding no precedent for development of this type is noted, however, each application is considered on a case by case basis on individual merit. The impact on the outlook from neighbouring properties is not a material planning consideration and therefore not relevant in the assessment and determination of this application. Any disturbance that the new property may cause to the peacefulness of the area is treated as speculative with no evidence that its residential use could cause a detrimental impact to neighbour amenity to such a degree that could justify an impediment to development. In any case, any issues in respect of excessive noise would be directed to the Head of Environmental and Public Protection (Environmental Health). Following consultation, the Head of Environmental and Public Protection (Environmental Health) offered no objection to the proposal.

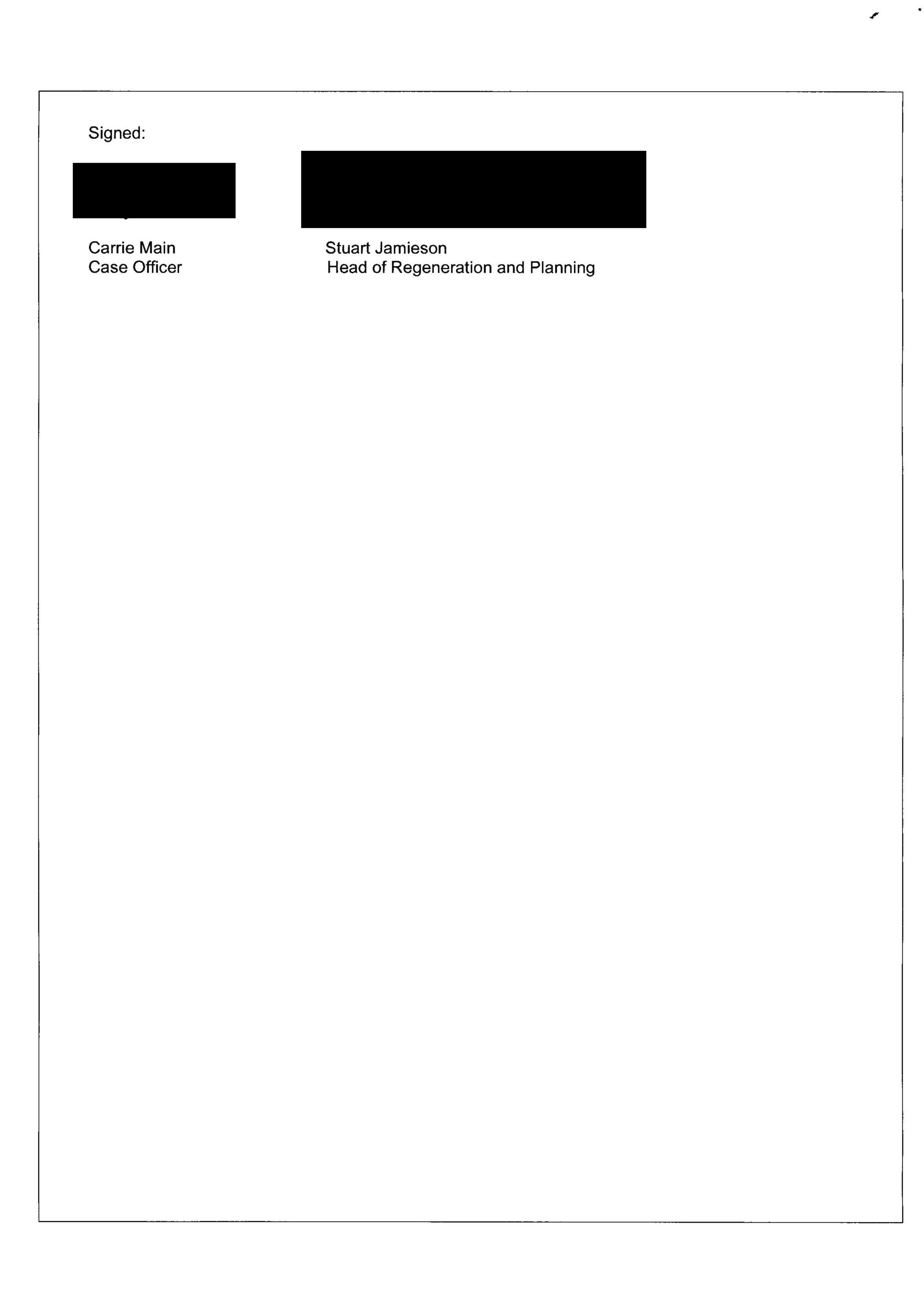
In conclusion, the proposal would compromise the historical pattern of development, urban form and high quality traditional design which gave rise to the designation of the Greenock West End Conservation Area, the overall character and amenity of the existing property and the established residential area. As such, I consider the proposal to be contrary to adopted Plan Policies RES1 criteria (a) and (f); RES5 criteria (a), (b), (c) and (d); HER1 and proposed Plan Policies 1, 20 and 28 alongside Historic Environment Scotland's policy and guidance and the guidance set out within both PAAN2s and PAAN3s. As such the proposal cannot be supported.

### RECOMMENDATION

That the application be refused.

## Reasons

- 1. The proposal by virtue of scale, form and design would adversely impact upon the historical pattern of development and high quality traditional design which gave rise to the designation of the Greenock West End Conservation Area. As such, I consider the proposal to be contrary to adopted Plan Policies HER1, RES1 criteria (a) and (f), RES5 criteria (a), (b), (c) and (d); and proposed Plan Policies 1, 20 and 28.
- 2. The proposal does not reflect the plot size, proportion of built ground to garden ground, distances to boundaries, established street frontage, roof design and use of materials and colours of properties within the immediate locality. The proposal therefore presents conflicts with the guidance within both adopted and proposed PAAN2s and PAAN3s.
- 3. The proposal is contrary to Historic Environment Scotland's Policy Statement as it does not seek to preserve or enhance the characteristics of the Conservation Area nor manage change to the historic environment with intelligence and understanding. Furthermore, it is not supported by the "Managing Change in the Historic Environment" guidance note on "Setting" which advises that development which does not respect the scale, design and detailing of existing buildings will not generally be supported.



### **DECISION NOTICE**

Inverclyde

Refusal of Planning Permission Issued under Delegated Powers

Regeneration and Planning Municipal Buildings Clyde Square Greenock PA15 1LY

Planning Ref: 19/0010/IC

Online Ref: 100150995-001

TOWN AND COUNTRY PLANNING (SCOTLAND) ACT 1997
TOWN AND COUNTRY PLANNING (DEVELOPMENT MANAGEMENT PROCEDURE)
(SCOTLAND)REGULATIONS 2013

Mr Jim Sweeney 6 Roseneath Street GREENOCK PA16 7RZ Nicholson McShane Architects Paul McShane Ladyburn Business Centre 10 Pottery Street GREENOCK PA15 2UH

With reference to your application dated 21st January 2019 for planning permission under the above mentioned Act and Regulation for the following development:-

Alterations, extension and conversion of former stables to form new dwelling at

6 Roseneath Street, Greenock

**Category of Application Local Application Development** 

The INVERCLYDE COUNCIL in exercise of their powers under the abovementioned Act and Regulation hereby refuse planning permission for the said development.

The reasons for the Council's decision are:-

- 1. The proposal by virtue of scale, form and design would adversely impact upon the historical pattern of development and high quality traditional design which gave rise to the designation of the Greenock West End Conservation Area. As such, I consider the proposal to be contrary to adopted Plan Policies HER1, RES1 criteria (a) and (f), RES5 criteria (a), (b), (c) and (d); and proposed Plan Policies 1, 20 and 28.
- The proposal does not reflect the plot size, proportion of built ground to garden ground, distances to boundaries, established street frontage, roof design and use of materials and colours of properties within the immediate locality. The proposal therefore presents conflicts with the guidance within both adopted and proposed PAAN2s and PAAN3s.
- 3. The proposal is contrary to Historic Environment Scotland's Policy Statement as it does not seek to preserve or enhance the characteristics of the Conservation Area nor manage change to the historic environment with intelligence and understanding. Furthermore, it is not supported by the "Managing Change in the Historic Environment" guidance note on "Setting" which advises that development which does not respect the scale, design and detailing of existing buildings will not generally be supported.

The reason why the Council made this decision is explained in the attached Report of Handling.





### Head of Regeneration and Planning

- If the applicant is aggrieved by the decision of the Planning Authority to refuse permission for or approval required by condition in respect of the proposed development, or to grant permission or approval subject to conditions, he may seek a review of the decision within three months beginning with the date of this notice. The request for review shall be addressed to The Head of Legal and Administration, Inverclyde Council, Municipal Buildings, Greenock,PA15 1LY.
- If permission to develop land is refused or granted subject to conditions, and the owner of the land claims that the land has become incapable of reasonably beneficial use in its existing state and cannot be rendered capable of reasonably beneficial use by the carrying out of any development which has been or would be permitted, he may serve on the planning authority a purchase notice requiring the purchase of his interest in the land in accordance with Part 5 of the Town and Country Planning (Scotland) Act 1997.

### Refused Plans: Can be viewed Online at http://planning.inverclyde.gov.uk/Online/

Drawing No:	Version:	Dated:	
18042_LP		04.01.2019	
18042_D_001		21.01.2019	
18042_D_002	Rev B	17.12.2018	
18042_D_003		21.01.2019	_
18042_D_004		08.01.2019	_
18042_D_005		08.01.2019	
18042_D_006		21.01.2019	

11. SUGGESTED ADVISORY NOTES SHOULD PLANNING PERMISSION BE GRANTED ON REVIEW

### ALTERATION, EXTENSION AND CONVERSION OF FORMER STABLES TO FORM NEW DWELLING:

6 ROSENEATH STREET, GREENOCK (19/0010/IC)

Suggested advisory notes should planning permission be granted on review

### **Advisory Notes:**

1. The applicant shall submit to the Planning Authority a detailed specification of the containers to be used to store waste materials and recyclable materials produced on the premises as well as specific details of the areas where such containers are to be located. The use of the residential accommodation shall not commence until the above details are approved in writing by the Planning Authority and the equipment and any structural changes are in place.

Reason: To protect the amenity of the immediate area, prevent the creation of nuisance due to odours, insects, rodents or birds.

- 2. All external lighting on the application site should comply with the Scottish Government Guidance Note "Controlling Light Pollution and Reducing Lighting Energy Consumption". Reason: To protect the amenity of the immediate area, the creation of nuisance due to light pollution and to support the reduction of energy consumption.
- 3. The sound insulation should have regard to advice and standards contained in the current Scottish Building Regulations.

Reason: To ensure that acceptable noise and vibration levels are not exceeded.

- 4. (i) Site Drainage: Suitable and sufficient measures for the effective collection and disposal of surface water should be implemented during the construction phase of the project as well as within the completed development to prevent flooding within this and nearby property.
- (ii) Rats, drains and sewers: Prior to the construction phase it is strongly recommended that any existing, but redundant, sewer/drainage connections should be sealed to prevent rat infestation and inhibit the movement of rats within the area via the sewers/drains.
- (iii) The applicant should be fully aware of the Construction (Design & Management) Regulations 2015 (CDM 2015) and its implications on client duties etc.
- (iv) Design and Construction of Buildings Gulls: It is very strongly recommended that appropriate measures be taken in the design of all buildings and their construction, to inhibit the roosting and nesting of gulls. Such measures are intended to reduce nuisance to, and intimidation of, persons living, working and visiting the development.

## 12. CORRECTIONS TO APPOINTED OFFICER'S REPORT OF HANDLING CONTENT

### CORRECTIONS TO REPORT OF HANDLING CONTENT

### Building footprint – current application (19/0010/IC)

	Plot size	Building footprint	Percentage of plot covered
Figure in the Report of Handling	309.6m²	195m²	63%
Correct figure	309.6m²	149.7m²	48%

### Roof height – current application (19/0010/IC)

	Increase in roof height
Figure in Report of Handling	1m
Correct figure	0.31m

### Building footprint – previous application (15/0024/IC)

	Plot size	Building footprint	Percentage of plot covered
Figure in the Report of Handling	309.6m²	61m²	21%
Correct figure	309.6m²	71.8m²	23%

### Previous applications

Application 15/0024/IC has been referred to in the Report of Handling.

Application 16/0102/IC which was granted in 2016 should also have been referenced.

13. PLANNING APPLICATION AND PLANS, APPOINTED OFFICER'S REPORT OF HANDLING AND DECISION NOTICE IN RELATION TO PLANNING APPLICATION 16/0102/IC



Municipal Buildings Clyde Square Greenock PA15 1LY Tel: 01475 717171 Fax: 01475 712 468 Email: devcont.planning@inverclyde.gov.uk Applications cannot be validated until all the necessary documentation has been submitted and the required fee has been paid. Thank you for completing this application form: ONLINE REFERENCE 100010016-001 The online reference is the unique reference for your online form only. The Planning Authority will allocate an Application Number when your form is validated. Please quote this reference if you need to contact the planning Authority about this application. Type of Application What is this application for? Please select one of the following: \* Application for planning permission (including changes of use and surface mineral working). Application for planning permission in principle. Further application, (including renewal of planning permission, modification, variation or removal of a planning condition etc) Application for Approval of Matters specified in conditions. **Description of Proposal** Please describe the proposal including any change of use: \* (Max 500 characters) Derelict stables converted to 2 bedroom 1 1/2 storey house while maintaining current footprint. ☐ Yes ☒ No Is this a temporary permission? \* ☐ Yes ☒ No If a change of use is to be included in the proposal has it already taken place? (Answer 'No' if there is no change of use.) \* Has the work already been started and/or completed? \* No □ Yes – Started □ Yes - Completed **Applicant or Agent Details** Are you an applicant or an agent? \* (An agent is an architect, consultant or someone else acting ☐ Applicant ☒ Agent on behalf of the applicant in connection with this application)

Agent Details							
Please enter Agent details							
Company/Organisation:	karen moir architects						
Ref. Number:		You must enter a Bi	uilding Name or Number, or both: *				
First Name: *	karen	Building Name:					
Last Name: *	moir	Building Number:	42				
Telephone Number: *	+447532428325	Address 1 (Street): *	moray pl				
Extension Number:		Address 2:					
Mobile Number:		Town/City: *	glasgow				
Fax Number:		Country: *	United Kingdom				
		Postcode: *	g412df				
Email Address: *	khmoir@gmail.com						
Is the applicant an individ	lual or an organisation/corporate entity? * inisation/Corporate entity						
Applicant Det	ails						
Please enter Applicant de	etails						
Title:	Mrs	You must enter a Bi	uilding Name or Number, or both: *				
Other Title:		Building Name:					
First Name: *	Jenny	Building Number:	6				
Last Name: *	Phillips	Address 1 (Street): *	Roseneath street				
Company/Organisation		Address 2:					
Telephone Number: *		Town/City: *	Greenock				
Extension Number:		Country: *	UK				
Mobile Number:		Postcode: *	PA16 7RZ				
Fax Number:							
Email Address: *							

Site Address Details				
Planning Authority:	Inverclyde Council			
Full postal address of the	site (including postcode where availab	le):		
Address 1:	6 Roseneath Street			
Address 2:				
Address 3:				
Address 4:				
Address 5:				
Town/City/Settlement:	Greenock			
Post Code:	PA16 7RZ			
Please identify/describe the	ne location of the site or sites			
		-		
Northing	677807	Easting	226274	
Pre-Application	on Discussion			
Have you discussed your	proposal with the planning authority? *		Ⅺ Yes ☐ No	
Pre-Application Discussion Details Cont.				
In what format was the fe	edback given? *			
☐ Meeting	elephone	Email		
Please provide a description of the feedback you were given and the name of the officer who provided this feedback. If a processing agreement [note 1] is currently in place or if you are currently discussing a processing agreement with the planning authority, please provide details of this. (This will help the authority to deal with this application more efficiently.) * (max 500 characters)				
Telephone calls/emails with Guy Phillips discussing the proposal in principal. Mr Phillips was encouraged by the fact that the proposals were conservative and that they maintained the building form.				
Title:	Mr	Other title:		
First Name:	Guy	Last Name:	Phillips	
Correspondence Referen Number:				
Note 1. A Processing agreement involves setting out the key stages involved in determining a planning application, identifying what information is required and from whom and setting timescales for the delivery of various stages of the process.				

Site Area			
Please state the site area:	352.00		
Please state the measurement type used:	Hectares (ha) Square Metres (sq.m)		
Existing Use			
Please describe the current or most recent use: *	(Max 500 characters)		
workshop (though currently derelict)			
Access and Parking			
	o or from a public road? * s the position of any existing. Altered or new access p ng footpaths and note if there will be any impact on the		
Are you proposing any change to public paths, put	olic rights of way or affecting any public right of acces	ss?* Yes 🗵 No	
If Yes please show on your drawings the position of arrangements for continuing or alternative public a	of any affected areas highlighting the changes you process.	opose to make, including	
How many vehicle parking spaces (garaging and c Site?	open parking) currently exist on the application	1	
How many vehicle parking spaces (garaging and c Total of existing and any new spaces or a reduced		1	
Please show on your drawings the position of existing and proposed parking spaces and identify if these are for the use of particular types of vehicles (e.g. parking for disabled people, coaches, HGV vehicles, cycles spaces).			
Water Supply and Drainage	e Arrangements		
Will your proposal require new or altered water sup	pply or drainage arrangements? *	ĭ Yes ☐ No	
Are you proposing to connect to the public drainage	e network (eg. to an existing sewer)? *		
Yes – connecting to public drainage network			
No – proposing to make private drainage arra	· ·		
Not Applicable – only arrangements for water	supply required		
Do your proposals make provision for sustainable (e.g. SUDS arrangements) *	drainage of surface water?? *	☐ Yes ☒ No	
Note:-			
Please include details of SUDS arrangements on y	your plans		
Selecting 'No' to the above question means that you could be in breach of Environmental legislation.			

Are you proposing to connect to the public water supply network? *			
⊠ Yes			
No, using a private water supply  No connection required			
If No, using a private water supply, please show on plans the supply and all works needed to provide it (on or off site).			
Assessment of Flood Risk			
Is the site within an area of known risk of flooding? *			
If the site is within an area of known risk of flooding you may need to submit a Flood Risk Assessment before your application can be determined. You may wish to contact your Planning Authority or SEPA for advice on what information may be required.			
Do you think your proposal may increase the flood risk elsewhere? *			
Trees			
Are there any trees on or adjacent to the application site? *			
If Yes, please mark on your drawings any trees, known protected trees and their canopy spread close to the proposal site and indicate if any are to be cut back or felled.			
Waste Storage and Collection			
Do the plans incorporate areas to store and aid the collection of waste (including recycling)? *			
If Yes or No, please provide further details: * (Max 500 characters)			
in res of two, please provide farther details. (wax 500 dialacters)			
There are outbuildings proposed to the south side of the property where domestic council bins will be located.			
There are outbuildings proposed to the south side of the property where domestic council bins will be located.			
There are outbuildings proposed to the south side of the property where domestic council bins will be located.  Residential Units Including Conversion			
There are outbuildings proposed to the south side of the property where domestic council bins will be located.  Residential Units Including Conversion  Does your proposal include new or additional houses and/or flats? *			
There are outbuildings proposed to the south side of the property where domestic council bins will be located.  Residential Units Including Conversion  Does your proposal include new or additional houses and/or flats? *  How many units do you propose in total? *  Please provide full details of the number and types of units on the plans. Additional information may be provided in a supporting			
There are outbuildings proposed to the south side of the property where domestic council bins will be located.  Residential Units Including Conversion  Does your proposal include new or additional houses and/or flats? *  How many units do you propose in total? *  Please provide full details of the number and types of units on the plans. Additional information may be provided in a supporting statement.			
There are outbuildings proposed to the south side of the property where domestic council bins will be located.  Residential Units Including Conversion  Does your proposal include new or additional houses and/or flats? *   How many units do you propose in total? *   Please provide full details of the number and types of units on the plans. Additional information may be provided in a supporting statement.  All Types of Non Housing Development – Proposed New Floorspace			
There are outbuildings proposed to the south side of the property where domestic council bins will be located.  Residential Units Including Conversion  Does your proposal include new or additional houses and/or flats? *			
There are outbuildings proposed to the south side of the property where domestic council bins will be located.  Residential Units Including Conversion  Does your proposal include new or additional houses and/or flats? *			

Planning Service Employee/Elected Member Interest				
Is the applicant, or the applicant's spouse/partner, either a member of staff within the planning service or an elected member of the planning authority? *				
Certificate	es and Notices			
CERTIFICATE AND NOTICE UNDER REGULATION 15 – TOWN AND COUNTRY PLANNING (DEVELOPMENT MANAGEMENT PROCEDURE) (SCOTLAND) REGULATION 2013				
One Certificate must be completed and submitted along with the application form. This is most usually Certificate A, Form 1, Certificate B, Certificate C or Certificate E.				
Are you/the applica	ant the sole owner of ALL the land? *	⊠ Yes □ No		
Is any of the land part of an agricultural holding? *				
Certificate	Required			
The following Land	Ownership Certificate is required to complete this section of the proposal:			
Certificate A				
Land Ownership Certificate				
Certificate and Notice under Regulation 15 of the Town and Country Planning (Development Management Procedure) (Scotland) Regulations 2013				
Certificate A				
I hereby certify that –				
(1) - No person other than myself/the applicant was an owner (Any person who, in respect of any part of the land, is the owner or is the lessee under a lease thereof of which not less than 7 years remain unexpired.) of any part of the land to which the application relates at the beginning of the period of 21 days ending with the date of the accompanying application.				
(2) - None of the land to which the application relates constitutes or forms part of an agricultural holding				
Signed:	karen moir			
On behalf of:	Mrs Jenny Phillips			
Date:	24/04/2016			
	☑ Please tick here to certify this Certificate. *			

## **Checklist – Application for Planning Permission**

Town and Country Planning (Scotland) Act 1997

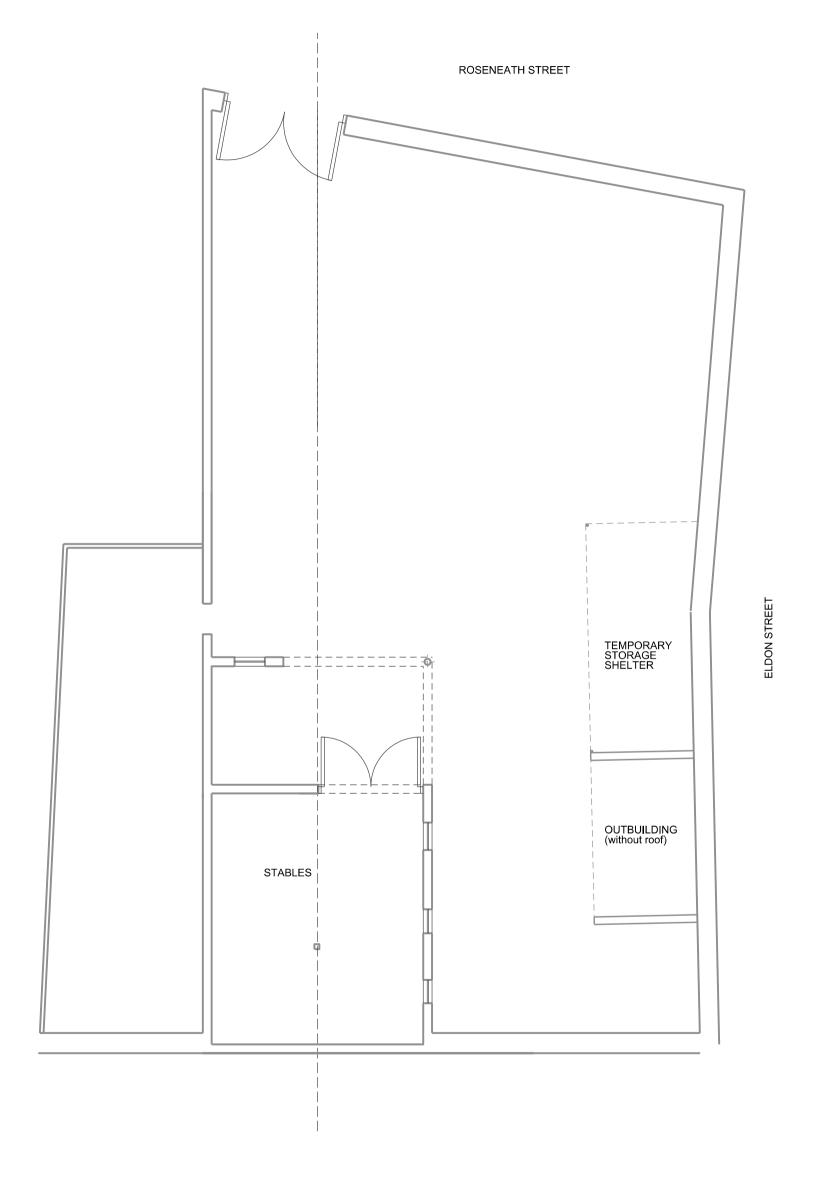
The Town and Country Planning (Development Management Procedure) (Scotland) Regulations 2013

Please take a few moments to complete the following checklist in order to ensure that you have provided all the necessary information

in support of your application. Failure to submit sufficient information with your application may result in your application being deeme invalid. The planning authority will not start processing your application until it is valid.	d
a) If this is a further application where there is a variation of conditions attached to a previous consent, have you provided a statemen that effect? *  Yes No Not applicable to this application	t to
b) If this is an application for planning permission or planning permission in principal where there is a crown interest in the land, have you provided a statement to that effect? *  Yes No Not applicable to this application	
c) If this is an application for planning permission, planning permission in principle or a further application and the application is for development belonging to the categories of national or major development (other than one under Section 42 of the planning Act), hav you provided a Pre-Application Consultation Report? *  Yes No Not applicable to this application	'e
Town and Country Planning (Scotland) Act 1997	
The Town and Country Planning (Development Management Procedure) (Scotland) Regulations 2013	
d) If this is an application for planning permission and the application relates to development belonging to the categories of national or major developments and you do not benefit from exemption under Regulation 13 of The Town and Country Planning (Development Management Procedure) (Scotland) Regulations 2013, have you provided a Design and Access Statement? *	r
Yes No Not applicable to this application	
e) If this is an application for planning permission and relates to development belonging to the category of local developments (subject to regulation 13. (2) and (3) of the Development Management Procedure (Scotland) Regulations 2013) have you provided a Design Statement? *	t
Yes No No Not applicable to this application	
f) If your application relates to installation of an antenna to be employed in an electronic communication network, have you provided a ICNIRP Declaration? *  Yes No No Not applicable to this application	an
g) If this is an application for planning permission, planning permission in principle, an application for approval of matters specified in conditions or an application for mineral development, have you provided any other plans or drawings as necessary:	
Site Layout Plan or Block plan.	
Elevations.	
Floor plans.	
Cross sections.	
Roof plan.	
Master Plan/Framework Plan.	
Landscape plan.	
Photographs and/or photomontages.	
Other.	
If Other, please specify: * (Max 500 characters)	
	]
	- 1

Provide copies of the followin	g documents if applicable:	
A copy of an Environmental S A Design Statement or Desig A Flood Risk Assessment. * A Drainage Impact Assessme Drainage/SUDS layout. * A Transport Assessment or T Contaminated Land Assessm Habitat Survey. * A Processing Agreement. *	n and Access Statement. * ent (including proposals for Sustainable Drainage Systems). * Travel Plan	Yes       N/A         Yes       N/A
Other Statements (please spe	ecify). (Max 500 characters)	
Declare – For A	pplication to Planning Authority	
	hat this is an application to the planning authority as described in this al information are provided as a part of this application.	form. The accompanying
Declaration Name:	Ms karen moir	
Declaration Date:	24/04/2016	
Payment Details	S	
Cheque: Mrs. J J Phillips , C	022038	Created: 25/04/2016 21:11







PL(060)010\_EXISTING GARDEN PLAN rev A

SCALE 1:100@A3

## NOTES:

Do not scale from this drawing.
 All dimensions to be site sized.
 Any drawing errors to be the attention of the Architect.
 Structural Engineer's drawings to take precedence for all structural information.

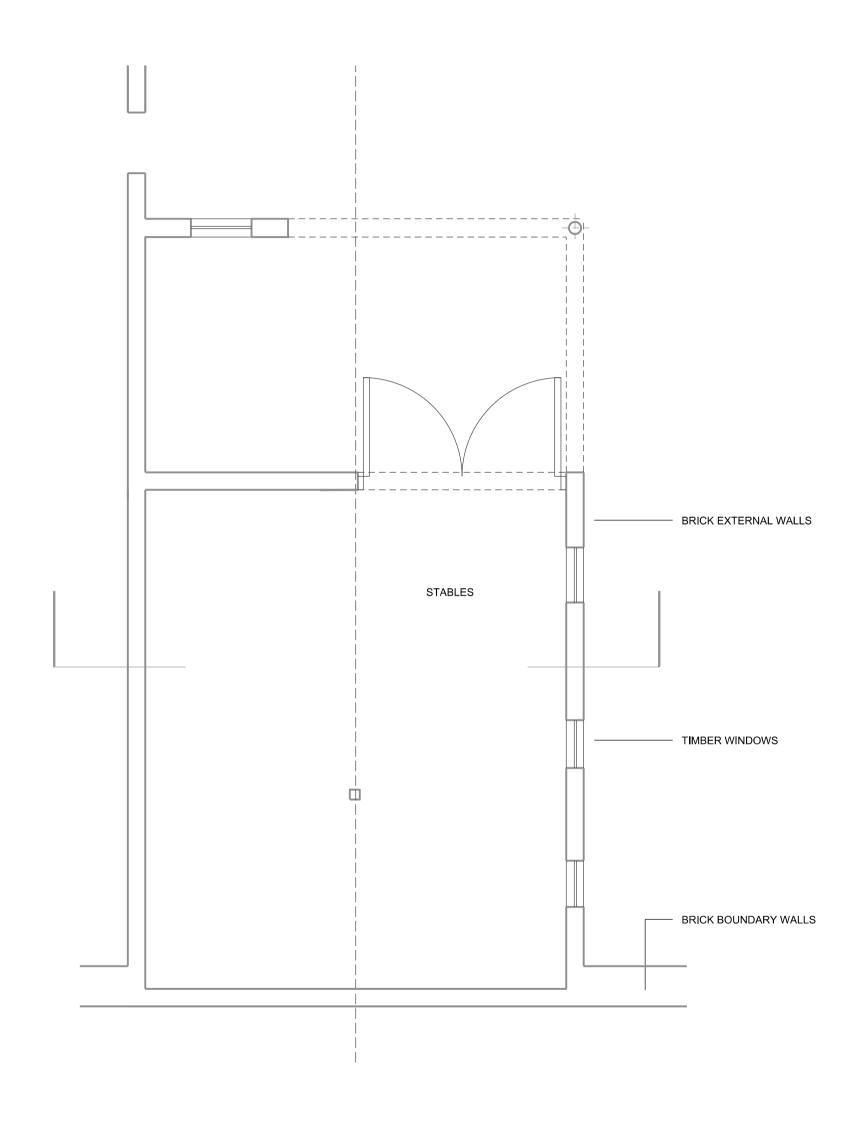
DATE REASON 25.04.16 PLANNING APP.

## PLANNING

P. 0141 632 4777 M. 07532428325 E. khmoir@gmail.com W. www.karenmoirarchitects.com

KAREN MOIR ARCHITECTS







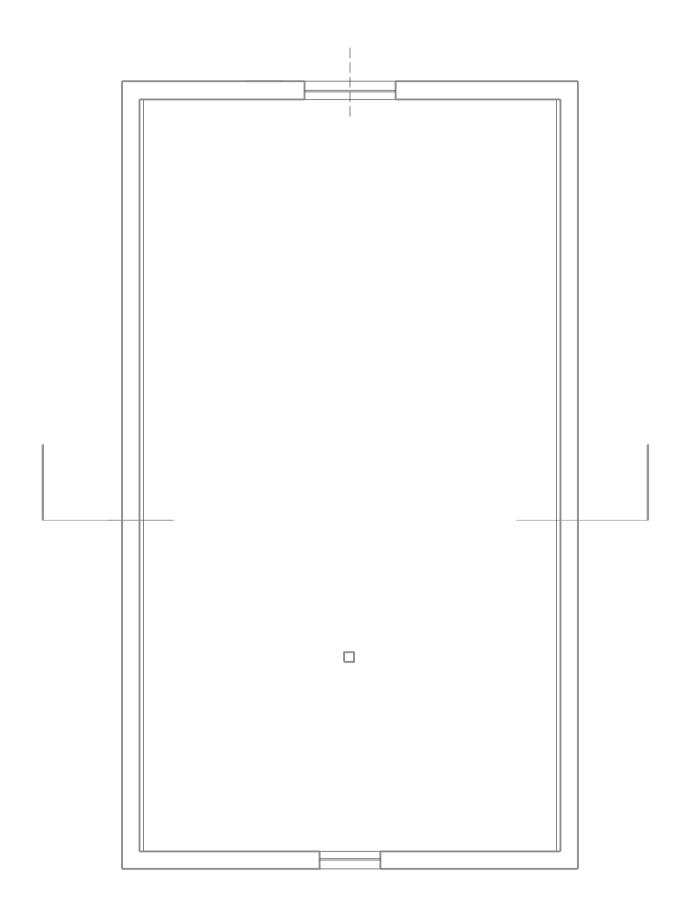
PL(060)011\_EXISTING GROUND PLAN rev A SCALE 1:50@A3

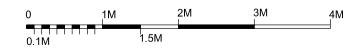
NOTES:

## PLANNING

DATE REASON KAREN MOIR ARCHITECTS 15.04.16 PLANNING APP. Do not scale from this drawing.
 All dimensions to be site sized.
 Any drawing errors to be the attention of the Architect.
 Structural Engineer's drawings to take precedence for all structural information. P. 0141 632 4777 M. 07532428325 E. khmoir@gmail.com W. www.karenmoirarchitects.com







PL(060)012\_EXISTING FIRST FLOOR PLAN rev A

SCALE 1:50@A3

## NOTES:

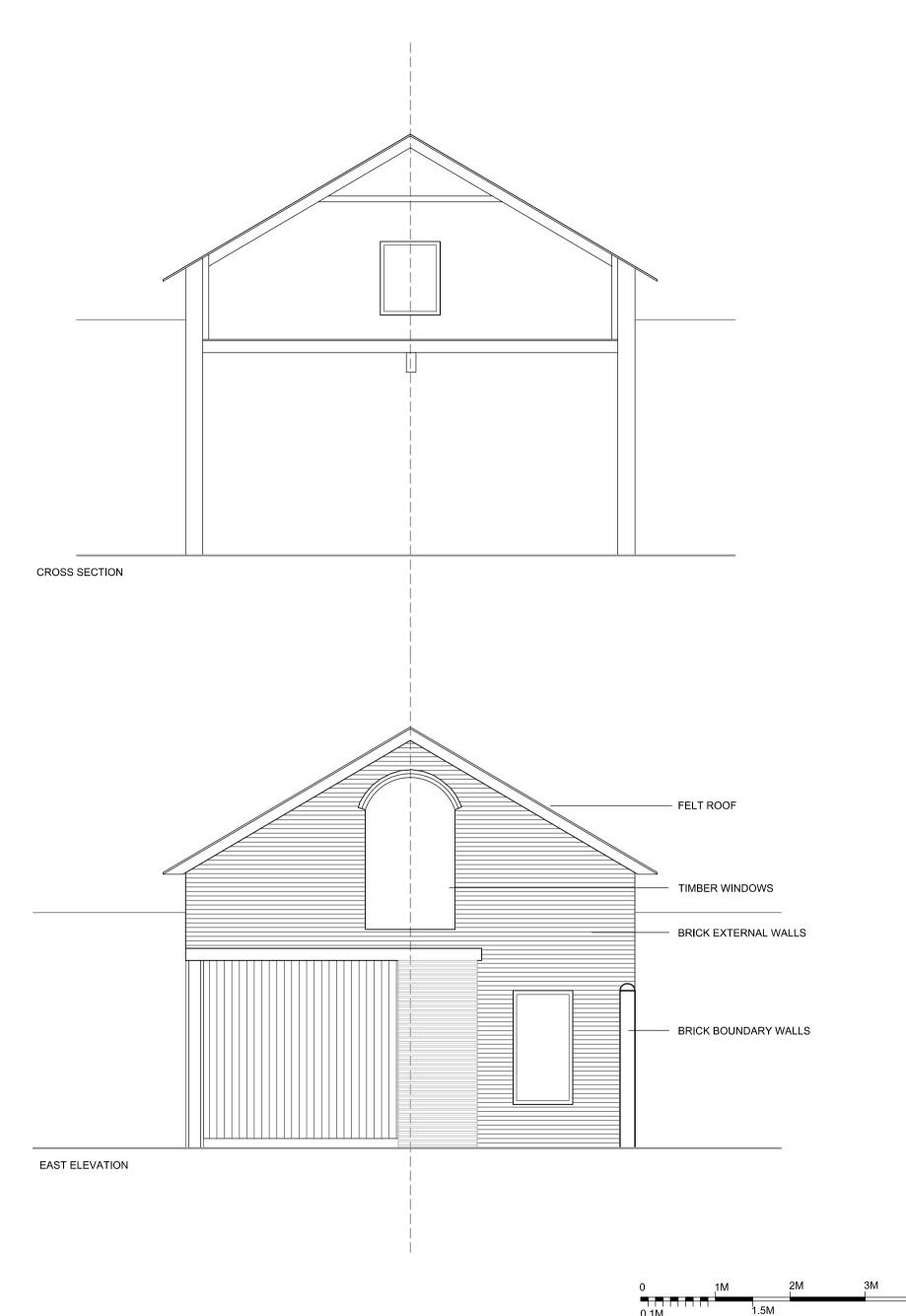
Do not scale from this drawing.
 All dimensions to be site sized.
 Any drawing errors to be the attention of the Architect.
 Structural Engineer's drawings to take precedence for all structural information.

 REV
 DATE
 REASON

 A
 15.04.16
 PLANNING APP.

## PLANNING

KAREN MOIR ARCHITECTS P. 0141 632 4777 M. 07532428325 E. khmoir@gmail.com W. www.karenmoirarchitects.com



PL(060)013\_EXISTING EAST ELEVATION AND CROSS SECTION rev A SCALE 1:50@A3

MR. AND MRS PHILLIPS 6 ROSENEATH STREET GREENOCK

## PLANNING

NOTES:

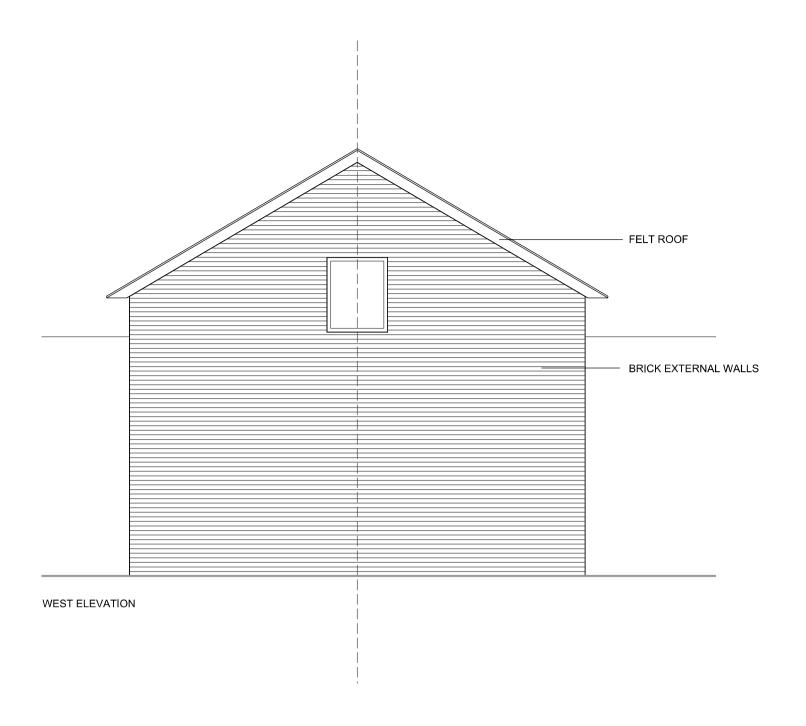
Do not scale from this drawing.
 All dimensions to be site sized.
 Any drawing errors to be the attention of the Archifect.
 Structural Engineer's drawings to take precedence for all structural information.


REV DATE REASON
A 15.04.16 PLANNING APP.

P. 0141 632 4777 M. 07532428325 E. khmoir@gmail.com W. www.karenmoirarchitects.com

KAREN MOIR ARCHITECTS

4M ∃





NORTH ELEVATION

PL(060)014 EXISTING NORTH AND WEST ELEVATIONS rev A SCALE 1:50@A3

## PLANNING

MR. AND MRS PHILLIPS 6 ROSENEATH STREET GREENOCK

NOTES:

Do not scale from this drawing.
 All dimensions to be site sized.
 Any drawing errors to be the attention of the Architect.
 Structural Engineer's drawings to take precedence for all structural information.

 REV
 DATE
 REASON

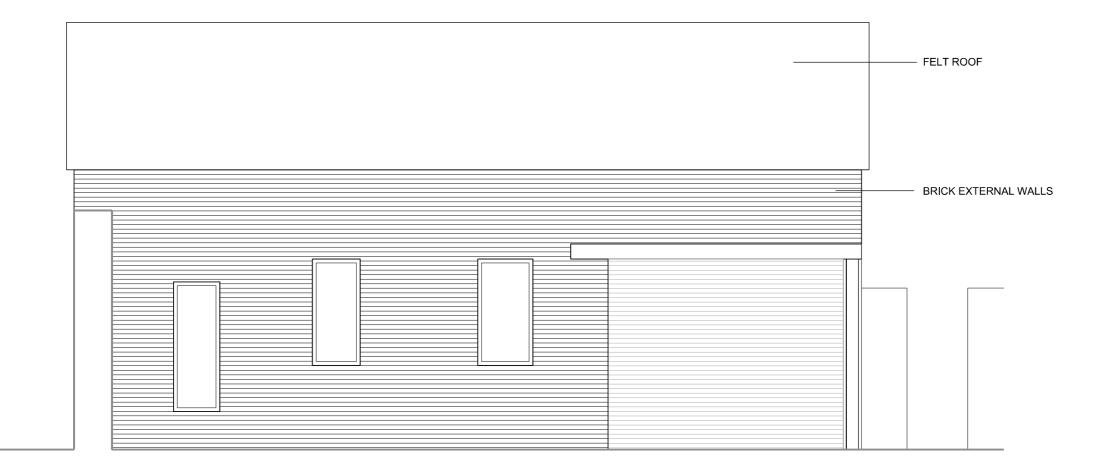
 A
 15.04.16
 PLANNING APP.

KAREN MOIR ARCHITECTS

ЗМ

4M ⊟

P. 0141 632 4777 M. 07532428325 E. khmoir@gmail.com W. www.karenmoirarchitects.com



## PLANNING

PL(060)015\_EXISTING SOUTH ELEVATION rev A SCALE 1:50@A3

MR. AND MRS PHILLIPS 6 ROSENEATH STREET GREENOCK

Do not scale from this drawing.
 All dimensions to be site sized.
 Any drawing errors to be the attention of the Architect.
 Structural Engineer's drawings to take precedence for all structural information.

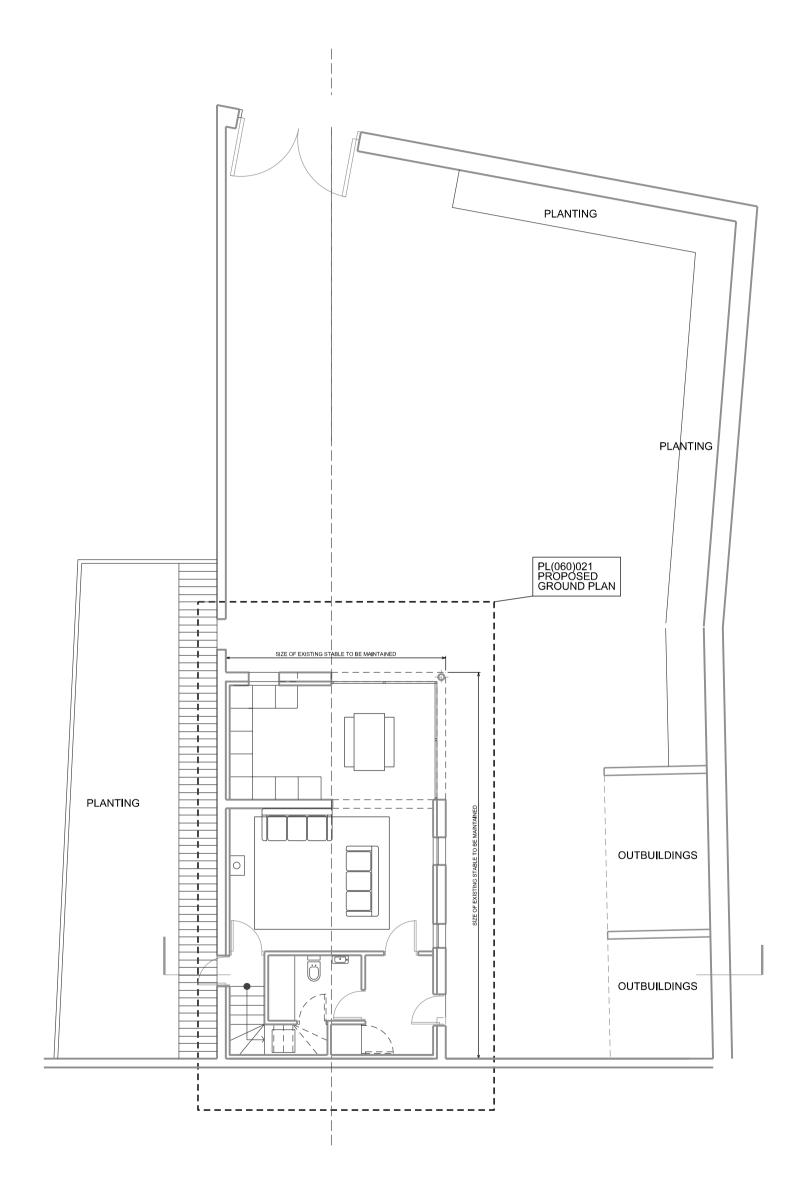
 REV
 DATE
 REASON

 A
 15.04.16
 PLANNING APP.

KAREN MOIR ARCHITECTS

P. 0141 632 4777 M. 07532428325 E. khmoir@gmail.com W. www.karenmoirarchitects.com





4M ∃

PL(060)020\_PROPOSED GARDEN PLAN rev B

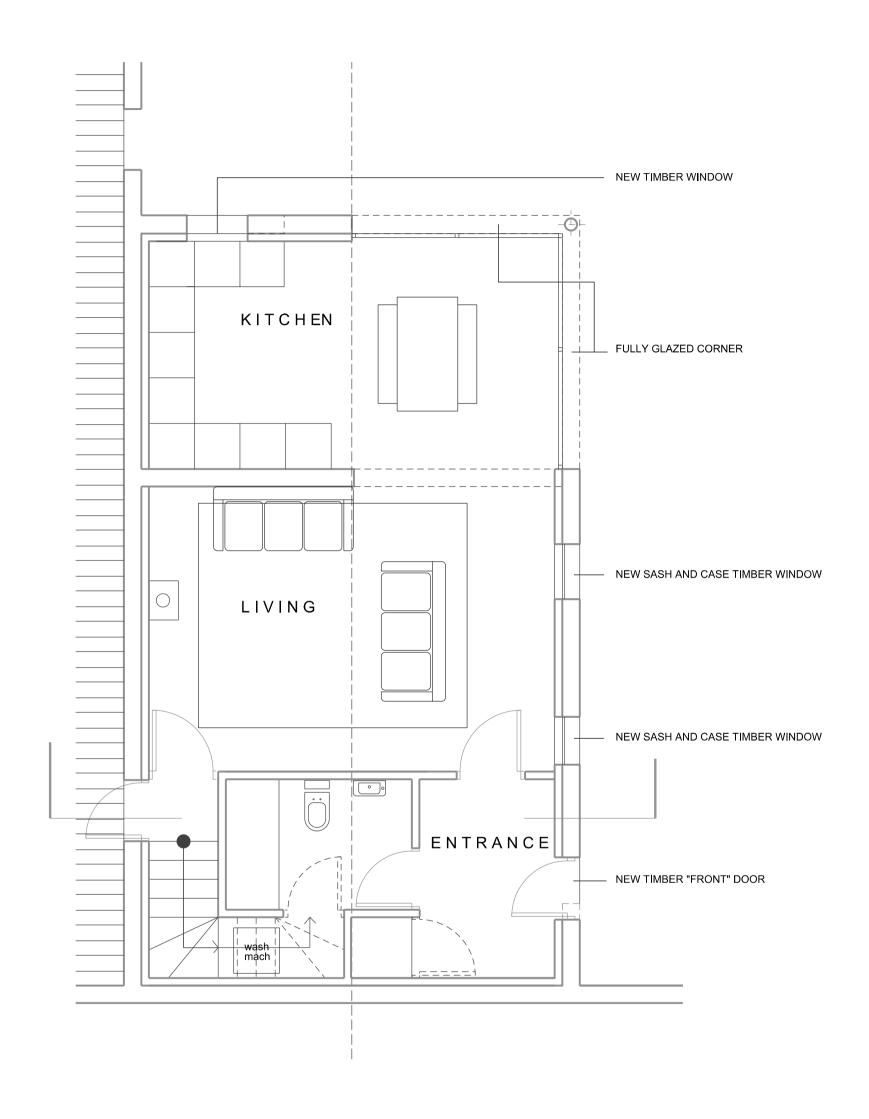
## PLANNING

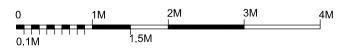
25.04.16 PLANNING APP. 15.06.16 NOTES ADDED FOR PLANNING

KAREN MOIR ARCHITECTS P. 0141 632 4777 M. 07532428325 E. khmoir@gmail.com W. www.karenmoirarchitects.com

SCALE 1:100@A3







PL(060)021\_PROPOSED GROUND PLAN rev C SCALE 1:50@A3

## NOTES:

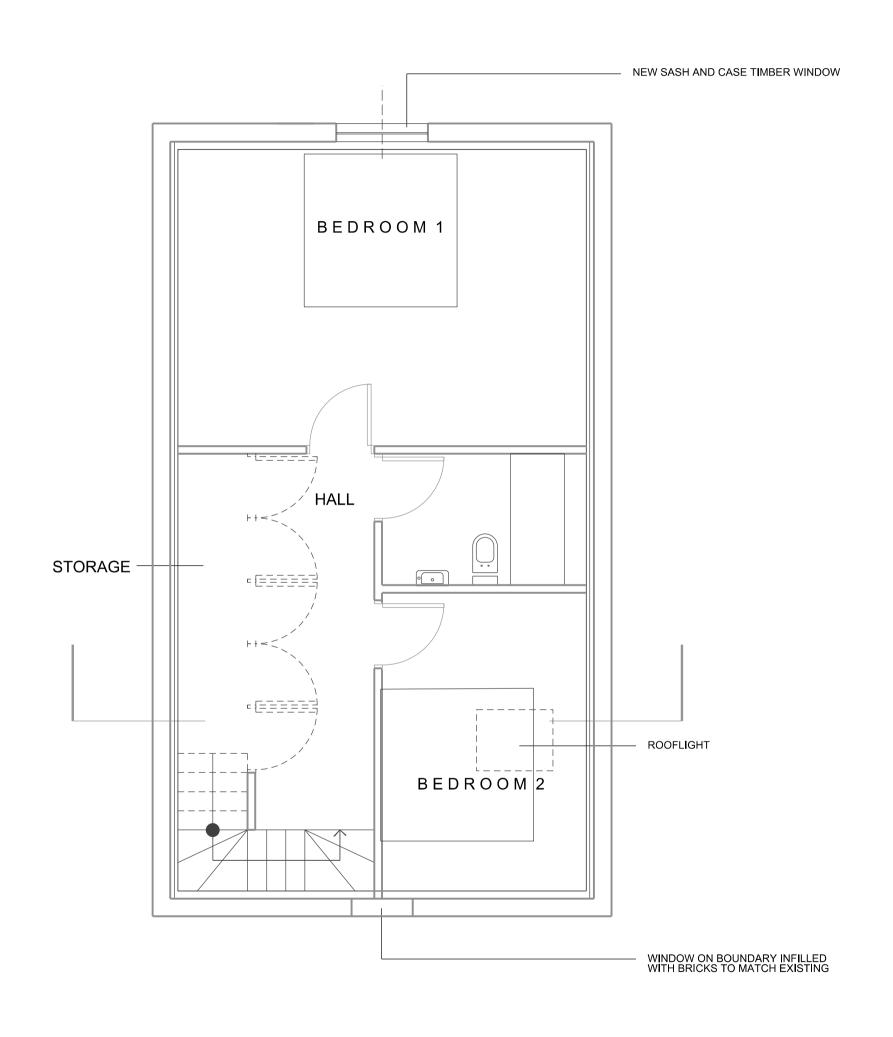
Do not scale from this drawing.
 All dimensions to be site sized.
 Any drawing errors to be the attention of the Archifect.
 Structural Engineer's drawings to take precedence for all structural information.

DATE REASON 15.04.16 PLANNING APP. 15.06.16 NOTES ADDED FOR PLANNING

## PLANNING

KAREN MOIR ARCHITECTS P. 0141 632 4777 M. 07532428325 E. khmoir@gmail.com W. www.karenmoirarchitects.com







PL(060)022\_PROPOSED FIRST FLOOR PLAN rev C SCALE 1:50@A3

## PLANNING

MR. AND MRS PHILLIPS 6 ROSENEATH STREET GREENOCK

NOTES:

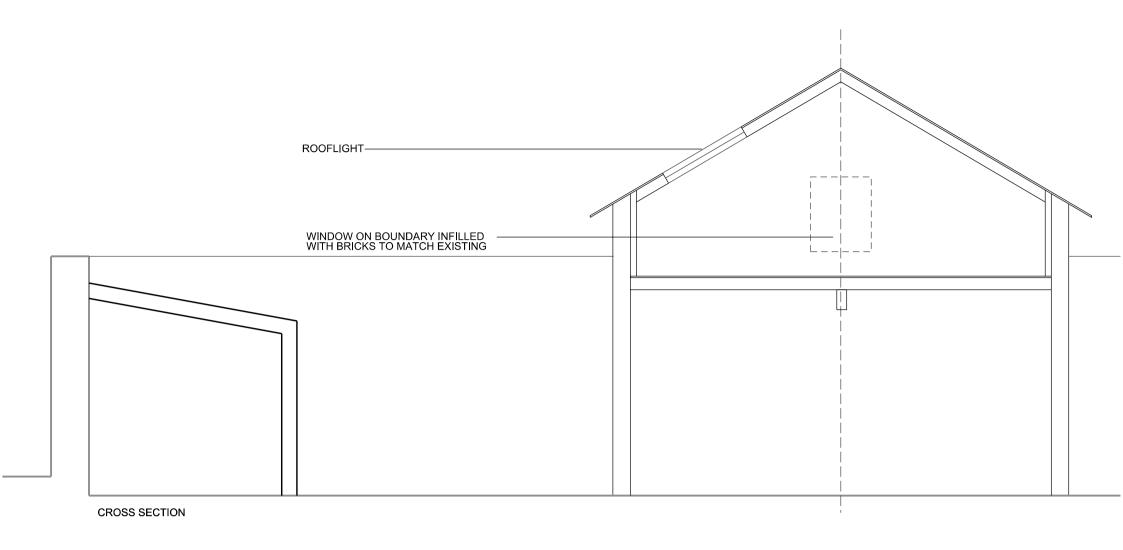
Do not scale from this drawing.
 All dimensions to be site sized.
 Any drawing errors to be the attention of the Architect.
 Structural Engineer's drawings to take precedence for all structural information.

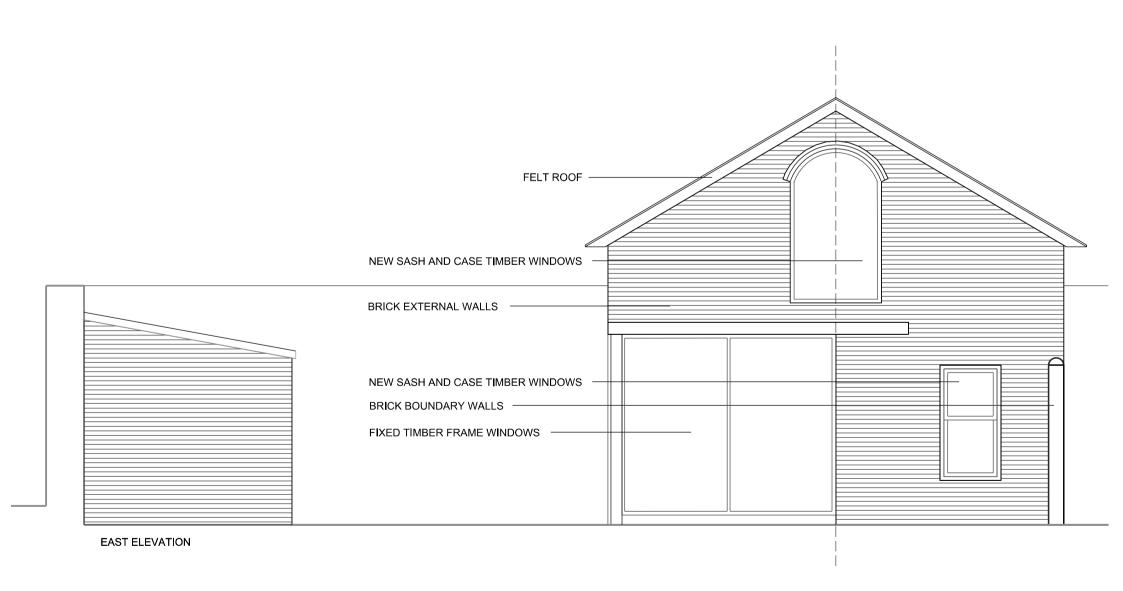
DATE REASON

15.04.16 PLANNING APP.
15.06.16 NOTES ADDED FOR PLANNING

KAREN MOIR ARCHITECTS

P. 0141 632 4777 M. 07532428325 E. khmoir@gmail.com W. www.karenmoirarchitects.com





4M

PL(060)023\_PROPOSED EAST ELEVATION AND CROSS SECTION rev C SCALE 1:50@A3

NOTES:

Do not scale from this drawing.
 All dimensions to be site sized.
 Any drawing errors to be the attention of the Architect.
 Structural Engineer's drawings to take precedence for all structural information.

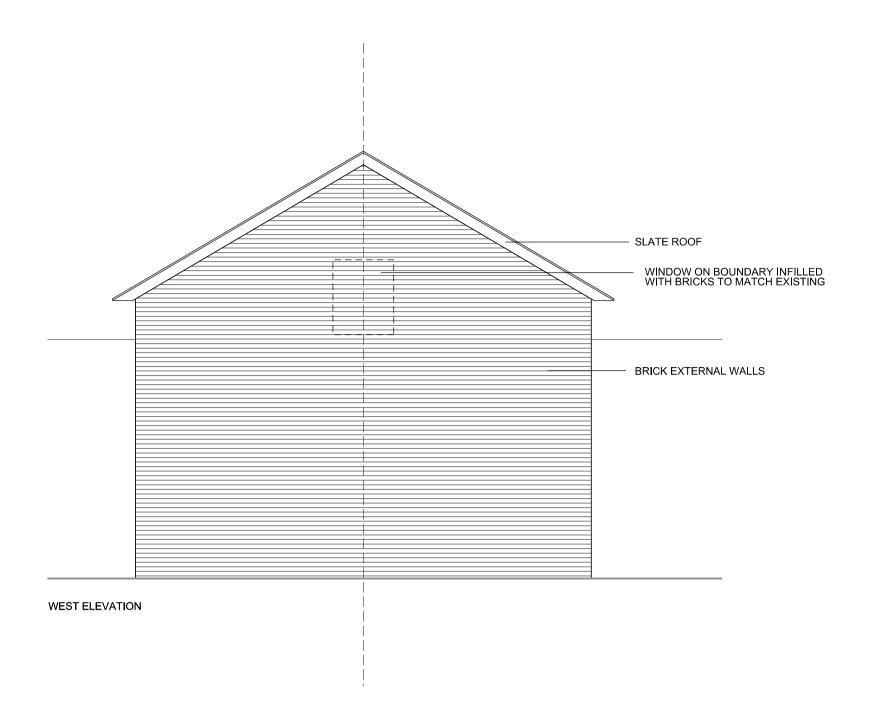
DATE REASON

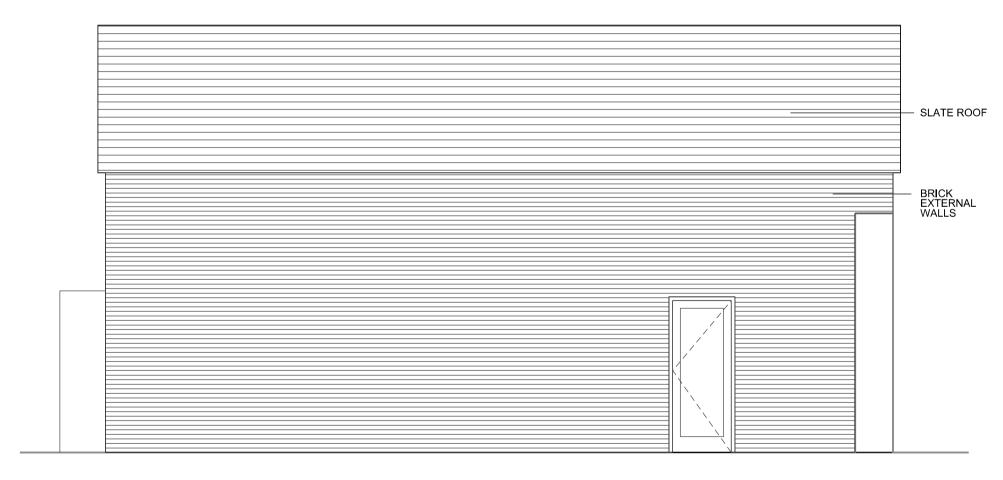
15,04.16 PLANNING APP.
15.06.16 NOTES ADDED FOR PLANNING, OUTBUILDING SECTION AND END ELE ADDED

## PLANNING

P. 0141 632 4777 M. 07532428325 E. khmoir@gmail.com W. www.karenmoirarchitects.com

KAREN MOIR ARCHITECTS





NORTH ELEVATION

0 1M 2M 3M 4M 0.1M 1.5M

PLANNING

PL(060)024\_PROPOSED NORTH AND WEST ELEVATIONS rev B SCALE 1:50@A3

MR. AND MRS PHILLIPS 6 ROSENEATH STREET GREENOCK NOTES:

Do not scale from this drawing.
 All dimensions to be site sized.
 Any drawing errors to be the attention of the Architect.
 Structural Engineer's drawings to take precedence for all structural information.

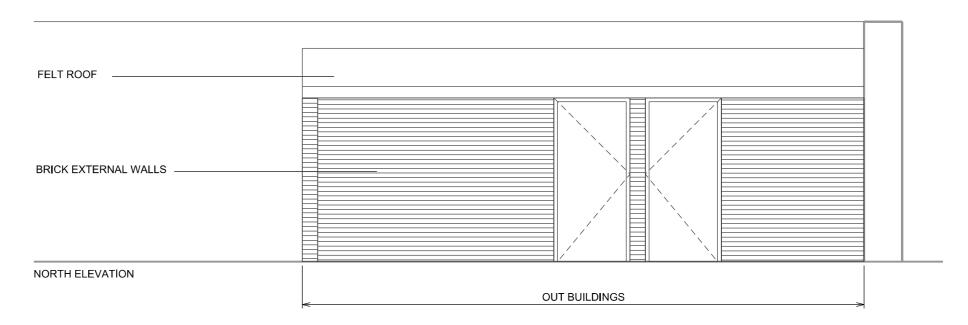
 REV
 DATE
 REASON

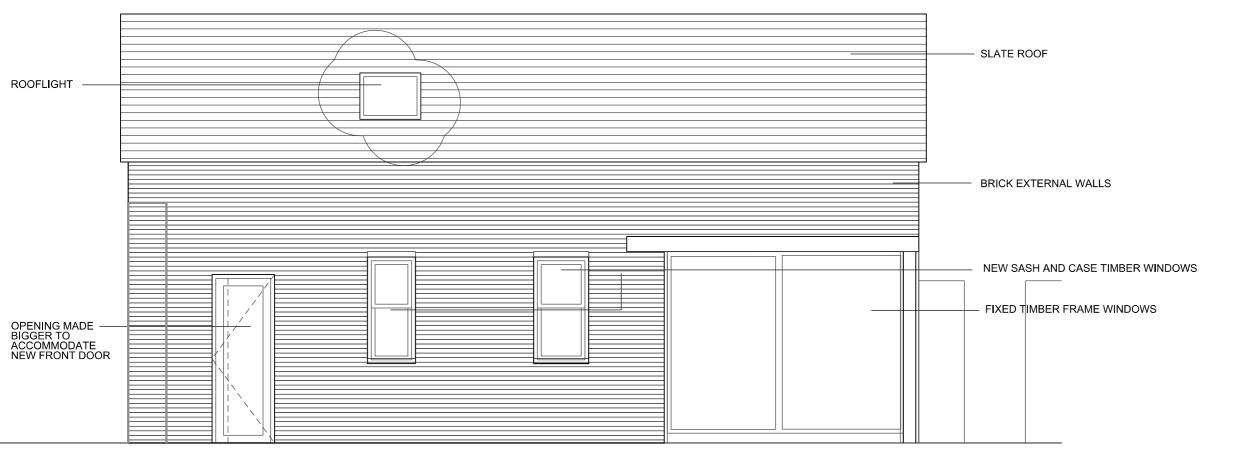
 A
 15.04.16
 PLANNING APP.

 B
 15.06.16
 NOTES ADDED FOR PLANNING

KAREN MOIR ARCHITECTS

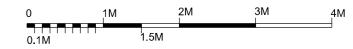
P. 0141 632 4777 M. 07532428325 E. khmoir@gmail.com W. www.karenmoirarchitects.com





SOUTH ELEVATION

PL(060)025\_PROPOSED SOUTH ELEVATION AND NORTH ELEVATION OF OUT BUILDINGS rev D SCALE 1:50@A3



## PLANNING

MR. AND MRS PHILLIPS 6 ROSENEATH STREET GREENOCK

NOTES:

Do not scale from this drawing.
 All dimensions to be site sized.
 Any drawing errors to be the attention of the Architect.
 Structural Engineer's drawings to take precedence for all structural information.

 DATE
 REASON

 15.04.16
 PLANNING APP.

 15.06.16
 NOTES ADDED FOR PLANNING

 21.06.16
 NOTES ADDED FOR PLANNING - ROOFLIGHT POSITION REVISED

#### KAREN MOIR ARCHITECTS

P. 0141 632 4777 M. 07532428325 E. khmoir@gmail.com W. www.karenmoirarchitects.com

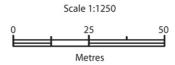








Roseneath Street, Greenock



Reproduction in whole or in part is prohibited without the prior permission of Ordnance Survey.

Ordnance Survey and the OS Symbol are registered trademarks and OS MasterMap® is a trademark of Ordnance Survey, the national mapping agency of Great Britain.

The representation of a road, track or path is no evidence of a right of way.

The representation of features as lines is no evidence of a property boundary.

Date Of Issue: 18 April 2016 Supplied By: Getmapping Supplier Plan Id: 160002\_1250 OS License Number: 100030848 Applicant: KAREN MOIR eDevelopment.Scot Reference: 6 ROSENEATH STREET



#### REPORT OF HANDLING

Report By:

**Guy Phillips** 

Report No:

16/0102/IC

Local Application Development

Contact Officer:

01475 712422

Date:

23<sup>rd</sup> June 2016

Subject:

Conversion of stables to a two bedroom, one and a half storey house at

6 Roseneath Street, Greenock

#### SITE DESCRIPTION

The approximately 320 square metres application site contains a two storey, former stable with loftspace at its upper level. The stable has a footprint of approximately 61 square metres and its rear elevation forms part of the boundary wall with the neighbouring property to the west. It is situated to the rear of a two storey property at 45 Esplanade/2 Roseneath Street, Greenock and is within the Greenock West End Conservation Area. External finishes are red common brick and roofing felt.

The land associated with the stable now comprises a separate plot described as 6 Roseneath Street and is situated at the corner of Roseneath Street and Eldon Street. It is generally rectangular in shape with a small additional area lying to the north. It is bound by an approximately 2.5m high stone wall to the east (Roseneath Street), the south (Eldon Street) and also to the west (the adjoining property). At the northern boundary, a timber fence approximately 1.20 metres in height separates the site from the rear garden of the existing house. Access to the site is via double gates from Roseneath Street.

#### **PROPOSAL**

It is proposed to convert the former stable to a three apartment dwelling house. The overall form of the building is to be retained with no changes proposed to its footprint, height, roof pitch and red brick wall finish. Changes to its external appearance comprise the provision of a natural slate roof finish in lieu of the existing roofing felt, the formation of a doorway on the north (side) elevation, the deletion of a high level window from the west (side gable) elevation, the provision of ground floor wrap-round glazing on the south-east corner of the building, the replacement of deadlights on the east and south elevations with sash and case appearance windows and the formation of a rooflight on the south roof slope.

Further detailed on the proposed plan is the demolition of an existing (roofless) outbuilding and temporary shelter which abut the south facing boundary wall and their replacement with a subdivided lean-to building to provide outdoor storage.

Vehicular access to the site remains via the existing gated access off Roseneath Street.

#### **DEVELOPMENT PLAN POLICIES**

Policy RES1 - Safeguarding the Character and Amenity of Residential Areas

The character and amenity of residential areas, identified on the Proposals Map, will be safeguarded and where practicable, enhanced. Proposals for new residential development will be assessed against and have to satisfy the following criteria:

- (a) compatibility with the character and amenity of the area;
- (b) details of proposals for landscaping;
- (c) proposals for the retention of existing landscape or townscape features of value on the site;
- (d) accordance with the Council's adopted roads guidance and Designing Streets, the Scottish Government's policy statement:
- (e) provision of adequate services; and
- (f) having regard to Supplementary Guidance on Planning Application Advice Notes.

Policy RES5 - Proposals for Changes to Properties for Residential Use

Proposals for the change of use, sub-division or conversion to properties to create new additional dwelling units, and for the alteration or extension to residential properties, will be assessed against and have to satisfy where appropriate, the following criteria:

- (a) the character and amenity of neighbouring properties;
- (b) impact on the streetscape;
- (c) impact on the character of the existing property;
- (d) accordance with the Council's adopted roads guidance; and having regard to Supplementary Guidance on Planning Application Advice Notes.

Policy HER1 - Development which Affects the Character of Conservation Areas

Development proposals which affect conservation areas will be acceptable where they are sympathetic to the character, pattern of development and appearance of the area. Such proposals will be assessed having regard to Historic Scotland's SHEP and "Managing Change in the Historic Environment" guidance note series.

Policy HER2 - Demolition in Conservation Areas

There will be a presumption against the demolition of unlisted buildings in conservation areas. Proposals will be assessed against the impact on the historical street pattern and building form. Proposals for demolition will not be considered in the absence of a planning application for a replacement development that enhances or preserves the character of the surrounding area. All such proposals will be assessed having regard to Historic Scotland's SHEP and 'Managing Change in the Historic Environment' guidance note series.

Planning Application Advice Note No 7 (PAAN7) "Window Replacement in Conservation Areas and in Listed Buildings" applies.

#### CONSULTATIONS

**Head of Environmental and Commercial Services** – no objections subject to two off-street parking spaces being provided within the site.

**Head of Safer and Inclusive Communities** - no objections subject to the attachment of conditions on waste storage and external lighting and advisory notes on site drainage, CDM Regulations and seagulls.

#### **PUBLICITY**

The application was advertised as a development affecting a conservation area.

#### SITE NOTICES

A site notice was posted as a development affecting a conservation area.

#### **PUBLIC PARTICIPATION**

No written representations have been received.

#### **ASSESSMENT**

The material considerations in the assessment of this application are the planning history of the site, the Local Development Plan, Historic Environment Scotland's Policy Statement (which replaces the SHEP) and "Managing Change in the Historic Environment" guidance note series, and the consultation responses.

In August last year the Council's Local Review Body granted planning permission for the change of use and alterations to the stable to form a dwellinghouse. That permission includes an approximately 1m increase in the building's ridge height and the construction of an approximately 8.75 square metres two storey side extension. The proposal under consideration in this report retains the building's existing ridge height and no extension is proposed.

Policy RES1 seeks to safeguard and, where practicable, enhance residential amenity and character. As a change of use of an existing building to create a residential unit, the best measure to determine whether or not the proposal meets this aim is to assess it against the relevant criteria within policy RES5, which are: (a) the character and amenity of neighbouring properties; (b) impact on the streetscape; (c) impact on the character of the existing property and; (d) accordance with the Council's adopted roads guidance and having regard to Supplementary Guidance on Planning Application Advice Notes.

Considering the character and amenity of neighbouring properties and impact upon streetscape, due to the orientation of buildings and the high walling and gates at the street frontages, the only significant impact of the proposal arises from the change in roofing material from roofing felt to natural slate. I consider this change to be in character with the existing building and the wider Conservation Area and, as such, has a positive impact upon neighbouring properties and streetscape. I do, however, consider it prudent to attach a condition reserving the choice of natural slate. I am satisfied that the proposal satisfies criteria (a) and (b) of policy RES5.

Considering the character of the existing building, impact of the proposed alterations to fenestration and doorways is confined to the plot due to the high boundary treatment onto the street frontages. I am, nevertheless, satisfied that all of the proposed changes to the external envelope of the building are sympathetic to its character and that it remains recognizable as a former stable. I am thus content that the proposal accords with criterion (c) of policy RES5.

The Head of Environmental and Commercial Services has offered no objections to the proposal and there is ample space within the plot to accommodate the two off-street parking spaces that he requests. I do, however, consider it prudent to attach a condition requiring the necessary parking spaces to be formed before the building is brought into use as a dwellinghouse. The replacement of the existing windows in the building with timber sash and case units accords with the design guidance in the Council's PAAN7 "Window Replacement in Conservation Areas and in Listed Buildings". Accordingly, I am satisfied that the proposal meets the requirements of criterion (d) of policy RES5.

The "Managing Change in the Historic Environment" guidance note series advises that in some circumstances, such as conversions, there may be grounds for the removal of existing windows and their replacement with new, more thermally efficient ones. This may be considered where the existing windows are inappropriate and the new windows can match the detailed design of historic ones. I consider that the replacement of the existing deadlights with sash and case windows is such a circumstance and that the proposal accords with this guidance.

It is further advised by the "Managing Change in the Historic Environment" guidance note series that the significance of a historic roof is derived from a number of factors including its covering material. There is a strong likelihood that the stable's original roof covering was natural slate. It follows that the reinstatement of a slate finish is appropriate to the building and meets with the design guidance in the "Managing Change in the Historic Environment" guidance note series.

I am content that the adaptation of the existing building for residential use reflects its historical status as the former stable associated with, but remaining subservient in scale to the main house at 45 Esplanade/2 Roseneath Street. The demolition of the small outhouse and its replacement with a lean-to store would have no discernible impact upon the Conservation Area and, as a consequence is acceptable in terms of policy HER2.

Given all of the above circumstances, it can be concluded that the proposal meets the aim of policy RES1 of safeguarding residential amenity and character, is sympathetic to the character, pattern of development and appearance of the Conservation Area in accordance with policy HER1 and is an intelligent and understanding management of the historic environment which accords with Historic Environment Scotland's Policy Statement.

Regarding the observations of the Head of Safer and Inclusive Communities, I have no objections to the advisory notes he recommends be attached on site drainage, CDM Regulations and seagulls. The conditions he recommends be attached on external lighting and waste storage, however, are matters controlled by other legislation and are not, therefore, appropriate to attach as planning conditions. I am, however, content to attach advisory notes on these matters.

Overall, I am content that the proposal merits support.

#### RECOMMENDATION

That the application be granted subject to the following conditions:

- That no development shall commence until a sample of the proposed natural slate has been submitted to and approved in writing by the Planning Authority: development thereafter shall proceed utilising the approved slate, unless the Planning Authority gives its prior written approval to any alternative.
- 2. That the use of the building as a dwellinghouse hereby approved shall not commence until two off-street parking spaces have been constructed within the plot: details of the required parking spaces shall be submitted for the prior written approval of the Planning Authority.

#### Reasons

- To ensure a continuity with slate finishes in this part of the Greenock West End Conservation Area.
- 2. To prevent obstructive parking on Roseneath Street and Eldon Street.



Case Officer: Guy Phillips



Head of Regeneration and Planning

#### DECISION NOTICE



Conditional Planning Permission Issued under Delegated Powers

Regeneration and Planning Municipal Buildings Clyde Square Greenock PA15 1LY

Planning Ref: 16/0102/IC

Online Ref: 100010016-001

TOWN AND COUNTRY PLANNING (SCOTLAND) ACT 1997
TOWN AND COUNTRY PLANNING (DEVELOPMENT MANAGEMENT PROCEDURE)
(SCOTLAND) REGULATIONS 2013

Mrs Jenny Phillips 6 Roseneath Street GREENOCK PA16 7RZ Karen Moir Architects 42 Moray Place GLASGOW G41 2DF

With reference to your application dated 26.04.2016 for planning permission under the abovementioned Act and Regulation for the following development:-

Conversion of stables to a two bedroom one and a half storey house at

6 Roseneath Street, Greenock

Category of Application: Local Application Development

The INVERCLYDE COUNCIL in exercise of their powers under the abovementioned Act and Regulation hereby grant planning permission for the said development in accordance with the plan(s) docquetted as relative hereto and the particulars given in the application.

In compliance with Section 58 of the Town and Country Planning (Scotland) Act,1997 this permission is granted subject to the condition that the development to which it relates must be begun not later than the expiration of 3 years beginning with the date of this permission.

Permission is issued subject to the following condition(s):

- That no development shall commence until a sample of the proposed natural slate has been submitted to and approved in writing by the Planning Authority: development thereafter shall proceed utilising the approved slate, unless the Planning Authority gives its prior written approval to any alternative.
- That the use of the building as a dwellinghouse hereby approved shall not commence until two off-street
  parking spaces have been constructed within the plot: details of the required parking spaces shall be
  submitted for the prior written approval of the Planning Authority.

The foregoing condition(s) are imposed by the Council for the following reason(s):-

- 1. To ensure a continuity with slate finishes in this part of the Greenock West End Conservation Area.
- To prevent obstructive parking on Roseneath Street and Eldon Street.






#### The reason why the Council made this decision is as follows:

1. The development is considered to comply with Development Plan policies.

#### Dated this 24th day of June 2016



#### Head of Regeneration and Planning

- 1 If the applicant is aggrieved by the decision of the Planning Authority to refuse permission for or approval required by condition in respect of the proposed development, or to grant permission or approval subject to conditions, he may seek a review of the decision within three months beginning with the date of this notice. The request for review shall be addressed to The Head of Legal and Administration, Inverciyde Council, Municipal Buildings, Greenock, PA15 1LY.
- 2 If permission to develop land is refused or granted subject to conditions, and the owner of the land claims that the land has become incapable of reasonably beneficial use in its existing state and cannot be rendered capable of reasonably beneficial use by the carrying out of any development which has been or would be permitted, he may serve on the planning authority a purchase notice requiring the purchase of his interest in the land in accordance with Part 5 of the Town and Country Planning (Scotland) Act 1997

#### **Additional Notes**

- The applicant shall submit to the Planning Authority a detailed specification of the containers to be used to store waste materials and recyclable materials produced on the premises as well as specific details of the areas where such containers are to be located. The use of the residential accommodation shall not commence until the above details are approved in writing by the Planning Authority and the equipment and any structural changes are in place.
- 2. All external lighting on the application site should comply with the Scottish Government Guidance Note "Controlling Light Pollution and Reducing Lighting Energy Consumption".
- Site Drainage: Suitable and sufficient measures for the effective collection and disposal of surface water should be implemented during construction phase of the project as well as within the completed development to prevent flooding within this and nearby property.
- The applicant should be fully aware of the Construction (Design & Management) Regulations 2015 (CDM 2015) and it's implications on client duties etc.
- Design and Construction of Buildings Gulls: It is very strongly recommended that appropriate measures be taken in the design of all buildings and their construction, to inhibit the roosting and nesting of gulls. Such measures are intended to reduce nuisance to, and intimidation of, persons living, working and visiting the development.

Approved Plans: Can be viewed Online at http://planning.inverclyde.gov.uk/Online/

Drawing No:	Version:	Dated:	
100030848		18.04.2016	
PL(060)010	Rev A	25.04.2016	
PL(060)011	Rev A	15.04.2016	

PL(060)012	Rev A	15.04.2016
PL(060)013	Rev A	15.04.2016
PL(060)014	Rev A	15.04.2016
PL(060)015	Rev A	15.04.2016
PL(060)020	Rev B	15.06.2016
PL(060)021	Rev C	15.06.2016
PL(060)022	Rev C	15.06.2016
PL(060)023	Rev C	15.06.2016
PL(060)024	Rev B	15.06.2016
PL(060)025	Rev D	21.06.2016

Appended to this decision notice are two forms: a "commencement of development form" and a "completion of development form". You are required to submit the former notice before starting work. Failure to do so is a breach of planning control under Section 123(1) of the Town and Country Planning (Scotland) Act 1997. You are required to submit the latter notice as soon as practicable after completion of the development. If a third form has been appended, a "form of notice to be displayed while development is in progress" you are required to display this in a prominent place at or in the vicinity of the site of the development; it must be readily visible to the public, and it must be printed on durable material. It is a breach of planning control not to display such a notice if required.

## 14 EMAIL DATED 20 AUGUST 2019 ON BEHALF OF APPOINTED OFFICER

### Rona McGhee

From:

David Ashman

Sent:

20 August 2019 10:40

To:

Rona McGhee

Cc:

paul@nicholsonmcshane.co.uk; Public Protection; Roads; Carrie Main

Subject:

RE: (Official) Review Of Decision to Refuse Planning Permission - Alteration,

Extension and Conversion of Former Stables to Form New Dwelling, 6 Roseneath

Street, Greenock (19/0010/IC)

#### Classification: Official

Rona,

With regard to your e-mail below and the earlier e-mail to which you refer, I am replying on behalf of Carrie Main who is presently on annual leave.

Having considered the content of the "Historic Environment Policy for Scotland" I am satisfied that there is no substantive change from the 2016 Historic Environment Scotland – Policy Statement to the extent that it would have lead to a different conclusion being reached on the planning merits of the proposal.

I trust that this information will be helpful. I have copied in the e-mail addresses listed below and will today be issuing a letter in the postal mail with a copy of this e-mail.

Regards,

David

# David Ashman Development Management Team Leader Regeneration and Planning

Inverclyde Council
Municipal Buildings
Clyde Square
Greenock
Inverclyde
PA15 1LY

Phone (office): 01475 712416

E-mail: devcont.planning@inverclyde.gov.uk

Inverclyde Council website – <u>www.inverclyde.gov.uk</u> Inverclyde on Twitter – twitter.com/inverclyde

Let us know how satisfied you are with the service received from Building Standards or Development Management by completing our customer survey at Survey Monkey - Building Standards or Survey Monkey - Development Management

From: Rona McGhee Sent: 19 August 2019 15:49

To: David Ashman < David. Ashman@inverclyde.gov.uk >

Cc: Carrie Main < Carrie. Main@inverclyde.gov.uk>

**Subject:** FW: (Official) Review Of Decision to Refuse Planning Permission - Alteration, Extension and Conversion of Former Stables to Form New Dwelling, 6 Roseneath Street, Greenock (19/0010/IC)

David

I refer to my email below.

I note that Carrie is currently on annual leave and I should be obliged if you would let me know if this will be dealt with by the 23 August deadline.

Regards, Rona

Rona McGhee
Senior Committee Officer
Legal & Property Services
Inverclyde Council
Municipal Buildings
Clyde Square
Greenock
Inverclyde
PA15 1LX

Phone - 01475 712113

e-mail - rona.mcghee@inverclyde.gov.uk

Inverclyde Council website – <u>www.inverclyde.gov.uk</u> Inverclyde on Twitter – <u>twitter.com/inverclyde</u>

Inverclyde Council - Best Government Services Employer in the UK 2016 – Bloomberg Business Best Employer Awards 2016

Inverclyde Council is an accredited Living Wage employer

From: Rona McGhee

**Sent:** 09 August 2019 08:31

To: Carrie Main

Subject: (Official) Review Of Decision to Refuse Planning Permission - Alteration, Extension and Conversion of

Former Stables to Form New Dwelling, 6 Roseneath Street, Greenock (19/0010/IC)

Classification: Official

Dear Ms Main

At the meeting of the Inverclyde Council Local Review Body (ILRB) on 7 August 2019, following consideration of the case papers, the ILRB agreed that it did not have sufficient information in order to proceed to determine the request for review. The case papers are available online at <a href="https://www.inverclyde.gov.uk">www.inverclyde.gov.uk</a> (click on Committee Meetings, then Local Review Body).

The ILRB agreed to seek the views of the applicant, the appointed officer and any other interested parties, i.e. statutory consultees and any other persons who made representations in connection with the planning application, through the "Written Submissions" procedure set out in Regulation 15 of the Town & Country Planning (Schemes of Delegation and Local Review Procedure) (Scotland) Regulations 2013 on Historic Environment Scotland's Historic

Environment Policy for Scotland (HEPS) published in May 2019, a copy of which is attached, as it impacts upon the application to the ILRB. HEPS supersedes the 2016 Historic Environment Scotland – Policy Statement (HESP) which in turn superseded the 2011 Scottish Historic Environment Policy (SHEP). The planning application was assessed on the basis of the HESP which was in place at the time the application was determined.

Accordingly, in terms of Regulation 15(1)(b), the ILRB seeks your views on the HEPS, as it impacts upon the application to the ILRB.

I would also advise you that, in terms of Regulation 15(2)(b) you are required to send your response to the ILRB within fourteen days of the date of this Notice (i.e.23 August). In terms of Regulation 15(3) you are also required to forward a copy of your response to the applicant, the applicant's agent and the interested parties whose details are set out in the schedule below.

On receipt of a copy of any response to the ILRB to this Notice, the applicant, the Appointed Officer or any of the interested parties have, in terms of Regulation 15(4) fourteen days in which to respond thereon to the ILRB. Should you submit such a response, you are also required to send a copy to those specified in the Schedule appended to this Notice.

Should you require any clarification in regard to the terms of this Notice, please do not hesitate to contact me.

Regards, Rona

#### SCHEDULE OF DETAILS OF APPLICANT, AGENT AND INTERESTED PARTIES

#### Applicant:

Mr Jim Sweeney 6 Roseneath Street GREENOCK PA16 7RZ

#### Agent:

Mr Paul McShane
Nicholson McShane Architects
Suite 1-01
Custom House
Custom House Place
GREENOCK
PA15 1EQ
(email: paul@nicholsonmcshane.co.uk)

#### **Interested Parties:**

Head of Environmental & Public Protection Inverclyde Council 105 Dalrymple Street GREENOCK PA15 1HU (email: public.protection@inverclyde.gov.uk)

Head of Roads and Transportation Inverclyde Council 8 Pottery Street GREENOCK PA15 2UH

(email: roads@inverclyde.gov.uk)

Mr Vincent Farrelly 46A Esplanade GREENOCK PA16 7SD

**Data Protection**: Inverciyde Council is obliged to comply with current Data Protection Laws and will use this information for purposes in relation to The Town and Country Planning (Schemes of Delegation and Local Review Procedure) (Scotland) Regulations 2013 and related purposes.

Inverclyde Council's Privacy Notice is available at www.inverclyde.gov.uk/privacy

Rona McGhee
Senior Committee Officer
Legal & Property Services
Inverclyde Council
Municipal Buildings
Clyde Square
Greenock
Inverclyde
PA15 1LX

Phone – 01475 712113 e-mail – <u>rona.mcghee@inverclyde.gov.uk</u>

Inverclyde Council website – <u>www.inverclyde.gov.uk</u> Inverclyde on Twitter – <u>twitter.com/inverclyde</u>

Inverclyde Council - Best Government Services Employer in the UK 2016 – Bloomberg Business Best Employer Awards 2016

Inverclyde Council is an accredited Living Wage employer